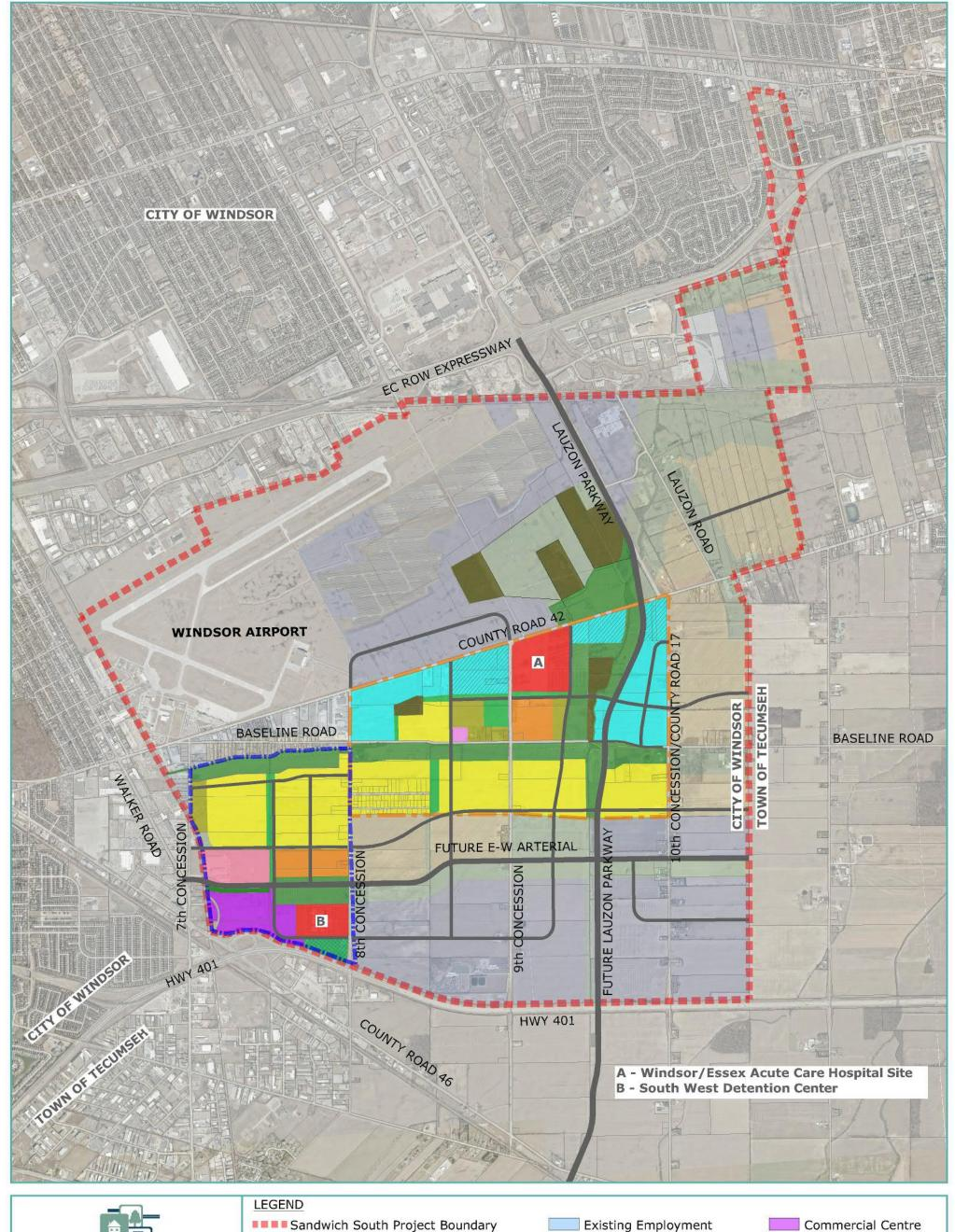
Appendix Figures







STUDY AREA MAP PROPOSED LAND USE

FIGURE A1-0

County Road 42 Secondary Plan Area East Pelton Secondary Plan Area

Low Density Residential

Medium Density Residential Business Park Type I Business Park Type II

Major Institutional

Existing Residential

Private Recreation Minor Institutional

Mixed Use

Natural Heritage Neighbourhood Commercial Open Space/Park

SWM Corridor Airport Solar Farm Future Employment Future Urban

Proposed Collector/ Arterial Roads



MAP DRAWING INFORMATION: DATA PROVIDED BY CITY OF WINDSOR 2019, MNRF 2019, TOWN OF TECLIMSEN 2019, "ESSEK REGION CONSERVATION AUTHORITY 2019, **COUNTY OF ESSEX 2019

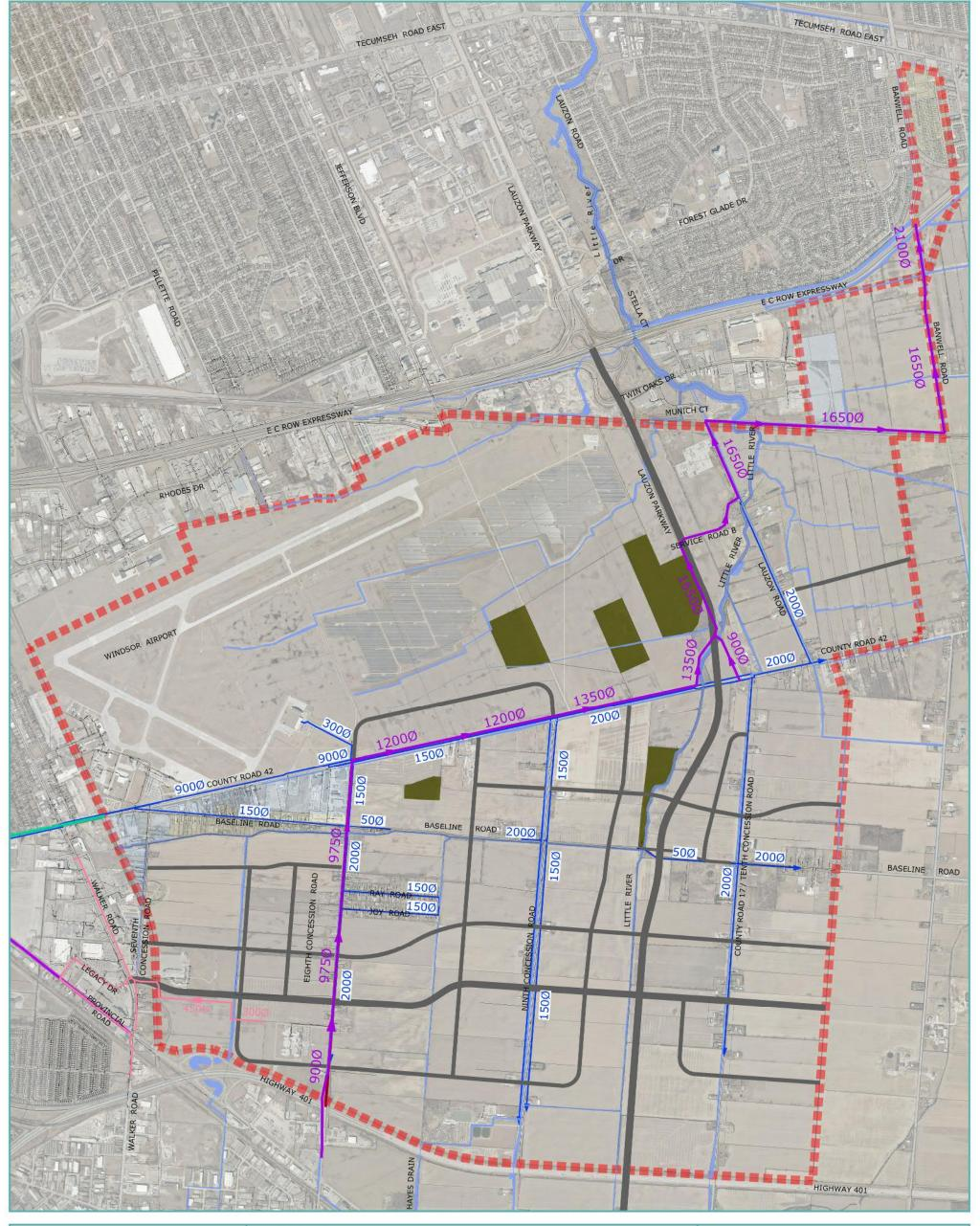
DILLON CONSULTING

MAP CREATED BY: RBH MAP CHECKED BY: LMH MAP COORDINATE SYSTEM: NAD 1983 CSRS UTM Zone 17N *DEM - CGVD28:78 DEM SURFACE DERIVED BY ERCA BASED ON MNRF LIDAR - DIGITAL TERRAIN MODEL (2016-18), COPYRIGHT ERCA, 2019. CONTAINS INFORMATION LICENSED UNDER THE OPEN GOVERNMENT LICENCE - ONTARIO. (WWW.ONTARIO.CA/PAGE/OPEN-GOVERNMENT-LICENCE-ONTARIO)

**2019 IMAGERY - THE DIGITAL MAP LAYERS HAVE BEEN USED WITH EXPRESS PERMISSION OF THE CONPORATION OF THE COUNTY OF ESSEX

SCALE: 1:15000 STATUS: FINAL PROJECT: 19-9817

DATE: May 03, 2023







EXISTING CONDITIONS FIGURES



WINDSOR CANADA

MAP DRAWING INFORMATION: DATA PROVIDED BY CITY OF WINDSOR 2019, MNRF 2019, TOWN OF TECUMSER 2019, *ESSEX REGION CONSERVATION AUTHORITY 2019, **COUNTY OF ESSEX 2019

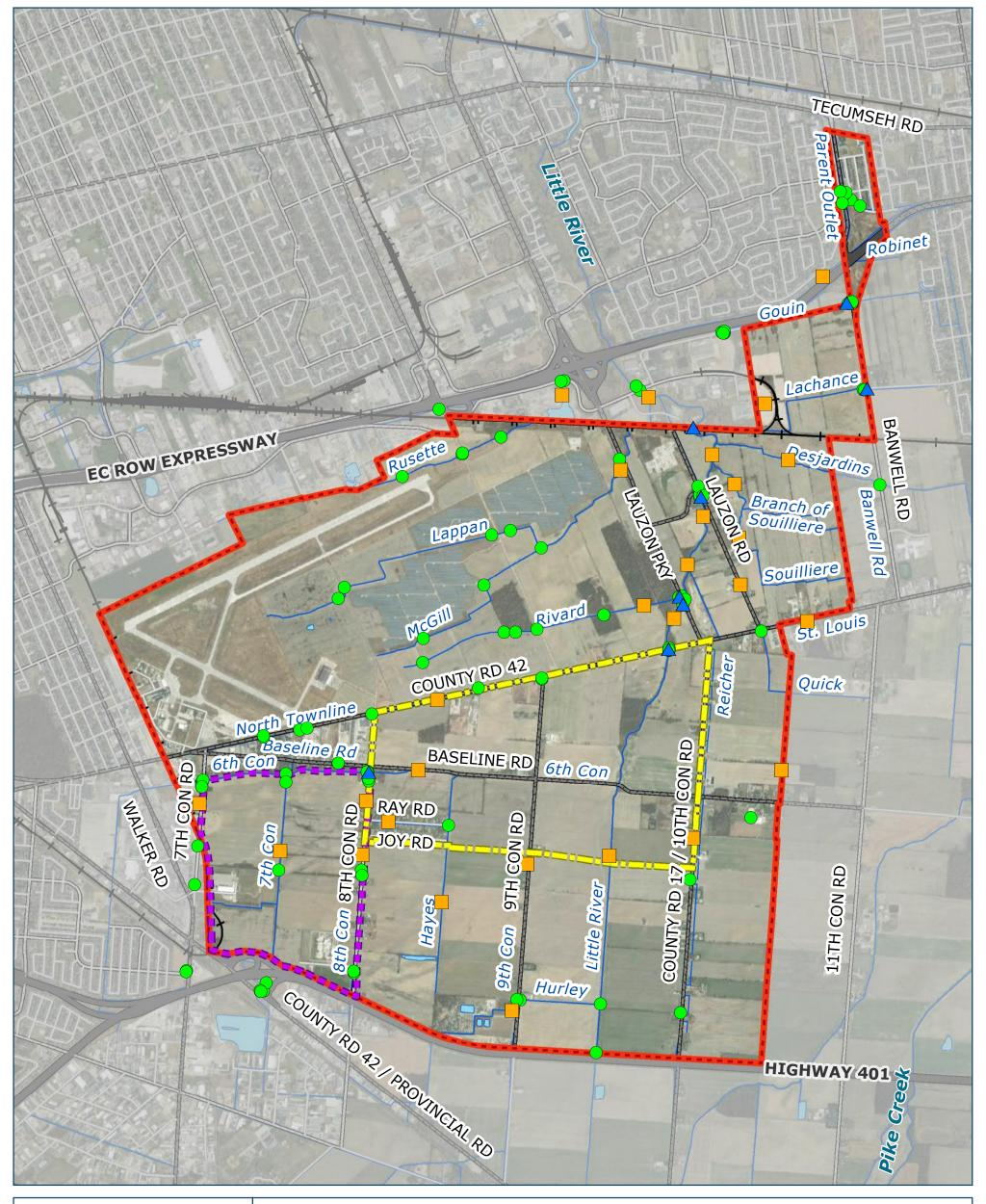
MAP CREATED BY: RBH MAP CHECKED BY: LMH MAP COORDINATE SYSTEM: NAD 1983 CSRS UTM Zone 17N

*DEM - CGVD28:78 DEM SURFACE DELIVED BY ERCA BASED ON MNRF LIDAR - DIGITAL TERRAIN MODEL (2016-18), COPYRIGHT ERCA, 2019. CONTAINS INFORMATION LICENSED UNDER THE OPEN GOVERNMENT LICENCE - ONTARIO. (WWW.ONTARIO.CA/PAGE/OPEN-GOVERNMENT-LICENCE-ONTARIO)

**2019 IMAGERY - THE DIGITAL MAP LAYERS HAVE BEEN USED WITH EXPRESS PERMISSION OF THE COUNTY OF ESSEX

SCALE: 1:12500 STATUS: FINAL PROJECT: 19-9817

DATE: April 26, 2023





SANDWICH SOUTH AQUATIC SURVEY LOCATIONS WITHIN THE STUDY AREA

FIGURE A4-1



Sandwich South Study Area

County Road 42 Secondary Plan Area East Pelton Secondary Plan Area

Expressway / Highway

--- Arterial Road

= Collector Road

Local / Other Road

Municipal Drain / Watercourse

Waterbody Hayes Drain Name

Aquatic Assessment Station

▲ Waldron, 2009

Ecoplans, 2011

Dillon, 2019 and 2020



CONSULTING

MAP DRAWING INFORMATION:
DATA PROVIDED BY CITY OF WINDSOR 2019, MNRF 2019, TOWN OF
TECUMSEH 2019, *ESSEX REGION CONSERVATION AUTHORITY 2019,
**COUNTY OF ESSEX 2019 MAP CREATED BY: ZJB /LK MAP CHECKED BY: KM
MAP COORDINATE SYSTEM: NAD 1983 CSRS UTM Zone 17N

*DEM - CGVD28:78 DEM SURFACE DERIVED BY ERCA BASED ON MNRF LIDAR - DIGITAL TERRAIN MODEL (2016-18). COPYRIGHT ERCA, 2019. CONTAINS INFORMATION LICENSED UNDER THE OPEN GOVERNMENT LICENCE - ONTARIO. (WWW.ONTARIO.CA/PAGE/OPEN-GOVERNMENT-LICENCE-ONTARIO

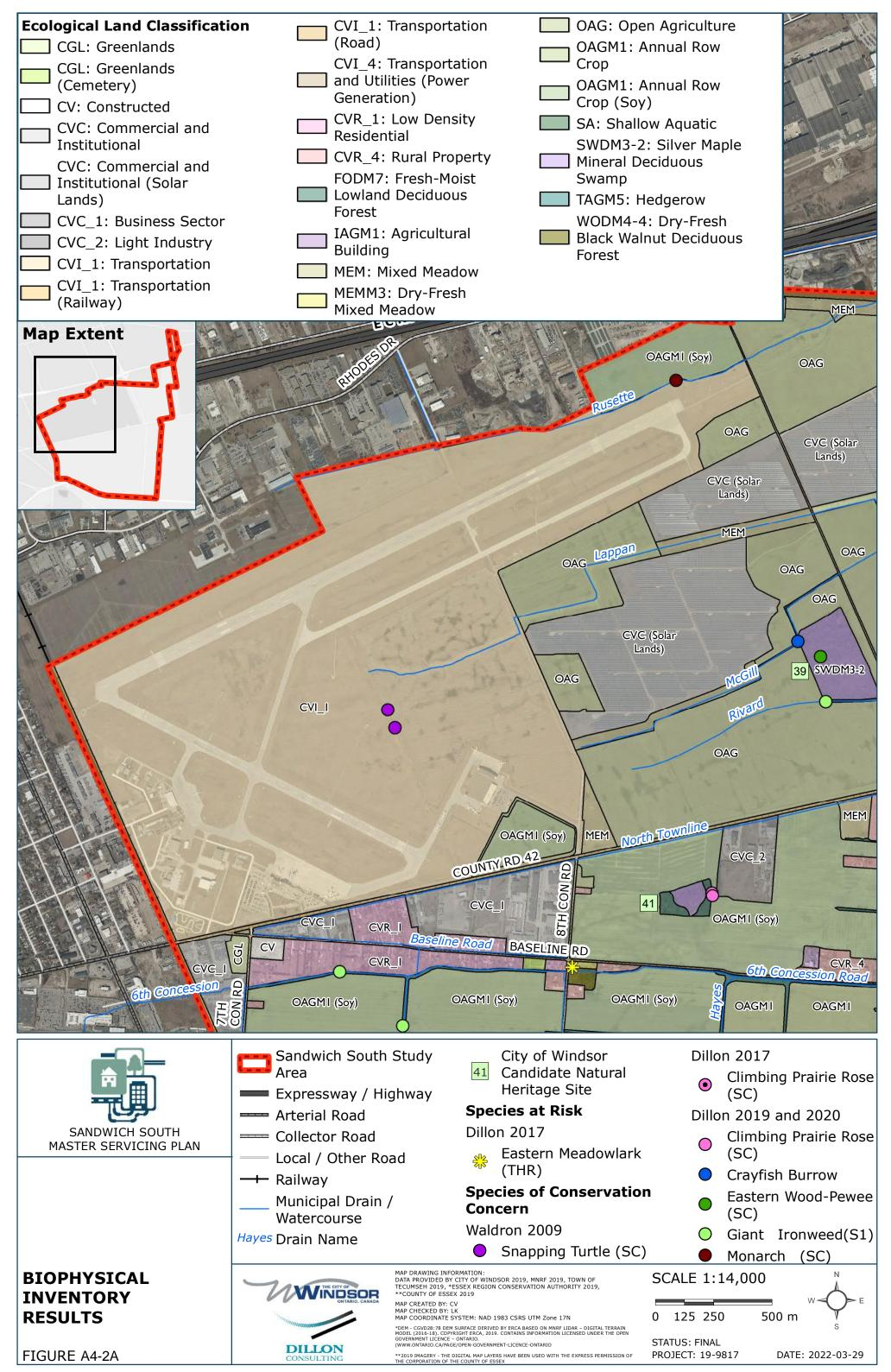
SCALE 1:30,000

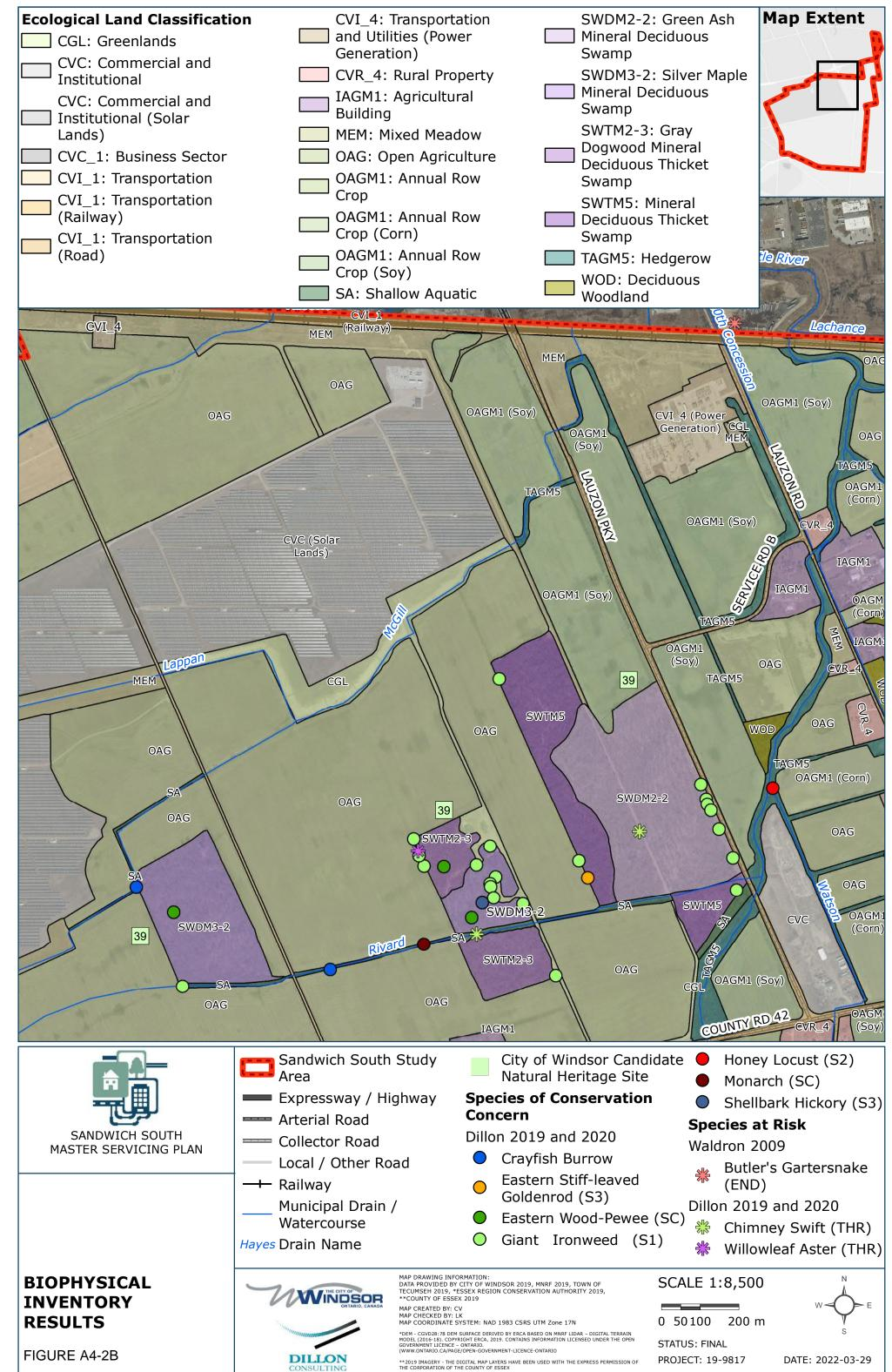


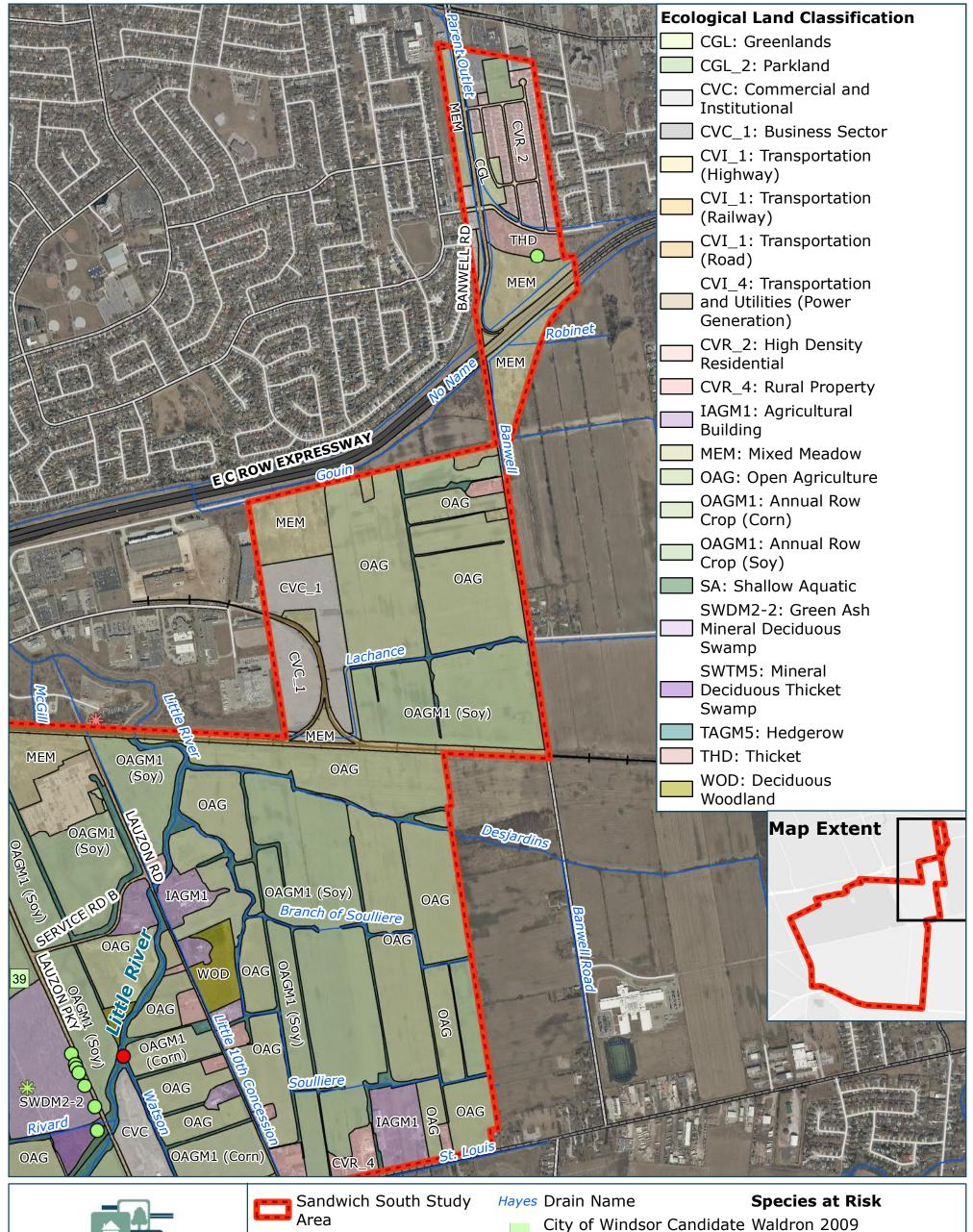
DATE: 2022-03-29

250 500 1,000 m

STATUS: FINAL PROJECT: 19-9817









Expressway / Highway

Arterial

= Collector

Local / Other

-- Railway

Municipal Drain / Watercourse

Natural Heritage Site

Species of Conservation Concern

Dillon 2019 and 2020

Giant Ironweed (S1)

Honey Locust (S2)

Butler's Gartersnake (END)

Dillon 2019 and 2020

Chimney Swift (THR)

BIOPHYSICAL INVENTORY **RESULTS**

FIGURE A4-2C

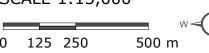


MAP DRAWING INFORMATION: DATA PROVIDED BY CITY OF WINDSOR 2019, MNRF 2019, TOWN OF TECUMSEH 2019, *ESSEX REGION CONSERVATION AUTHORITY 2019, **COUNTY OF ESSEX 2019 MAP CREATED BY: CV MAP CHECKED BY: LK MAP COORDINATE SYSTEM: NAD 1983 CSRS UTM Zone 17N

*DEM - CGVD28:78 DEM SURFACE DERIVED BY ERCA BASED ON MNRF LIDAR - DIGITAL TERRAIN MODEL (2016-18). COPYRIGHT ERCA, 2019. CONTAINS INFORMATION LICENSED UNDER THE OPEN GOVERNMENT LICENCE - ONTARIO. (WWW.ONTARIO.CA/PAGE/OPEN-GOVERNMENT-LICENCE-ONTARIO

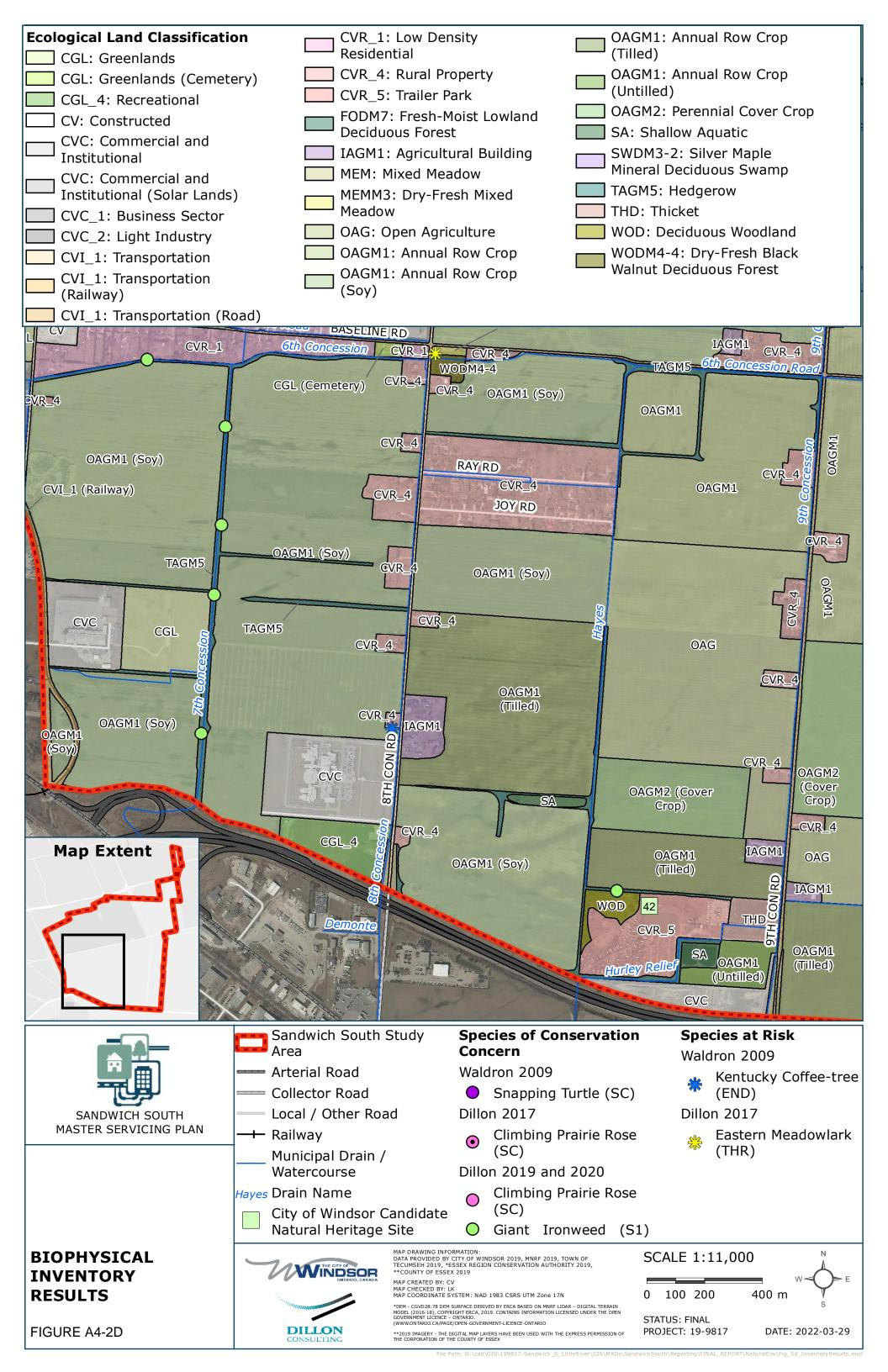
**2019 IMAGERY - THE DIGITAL MAP LAYERS HAVE BEEN USED WITH THE EXPRESS PERMISSION OF THE CORPORATION OF THE COUNTY OF ESSEX

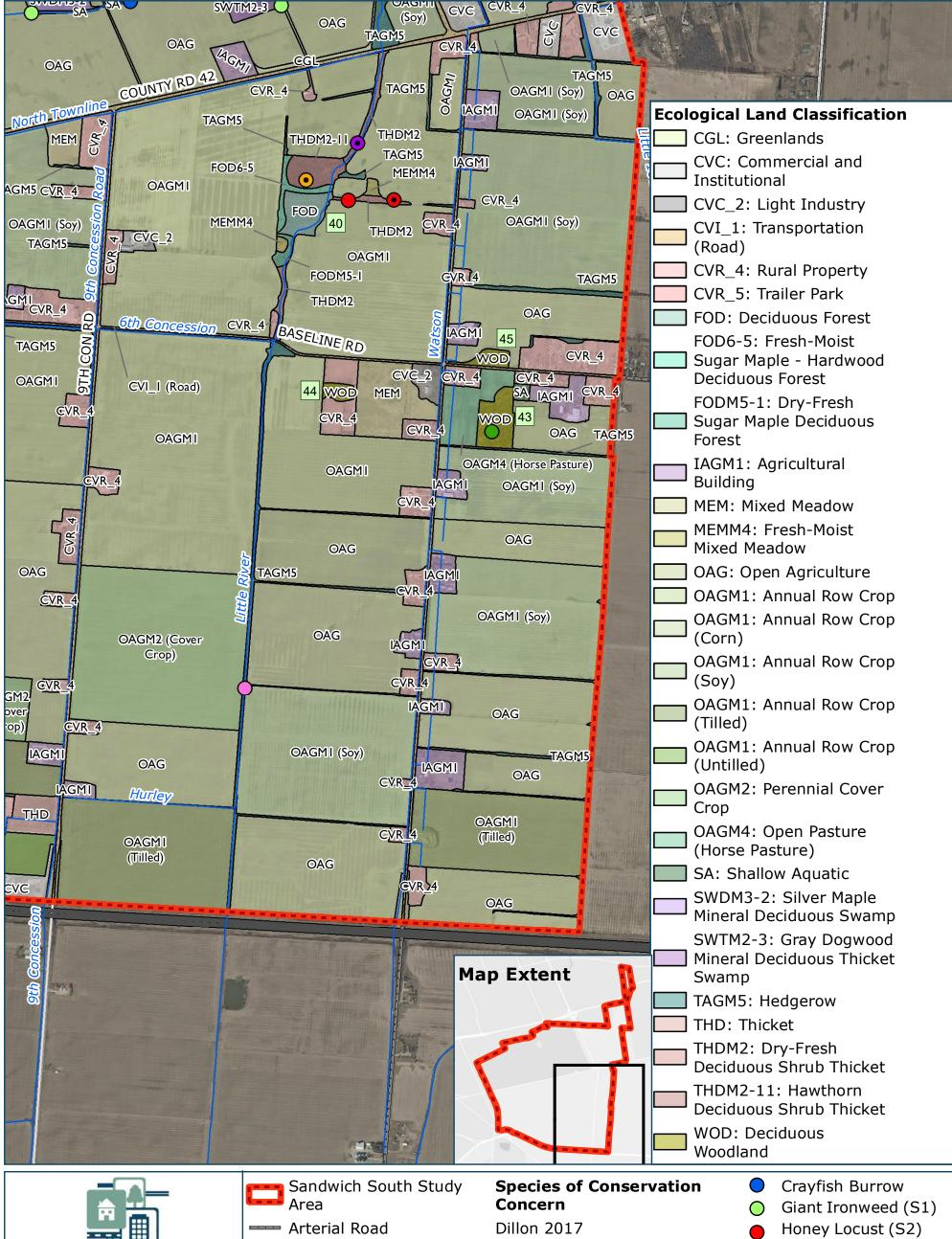
SCALE 1:13,000



STATUS: FINAL PROJECT: 19-9817

DATE: 2022-03-29







Municipal Drain / Watercourse

Hayes Drain Name

City of Windsor Candidate Dillon 2019 and 2020 Natural Heritage Site

Wood Thrush (SC)

Honey Locust (S2)

Snapping Turtle (SC)

Climbing Prairie Rose (SC)

Eastern Wood-Pewee (SC)

BIOPHYSICAL INVENTORY **RESULTS**

FIGURE A4-2E



DILLON

CONSULTING

MAP DRAWING INFORMATION: DATA PROVIDED BY CITY OF WINDSOR 2019, MNRF 2019, TOWN OF TECUMSEN 2019, *ESSEX REGION CONSERVATION AUTHORITY 2019, **COUNTY OF ESSEX 2019

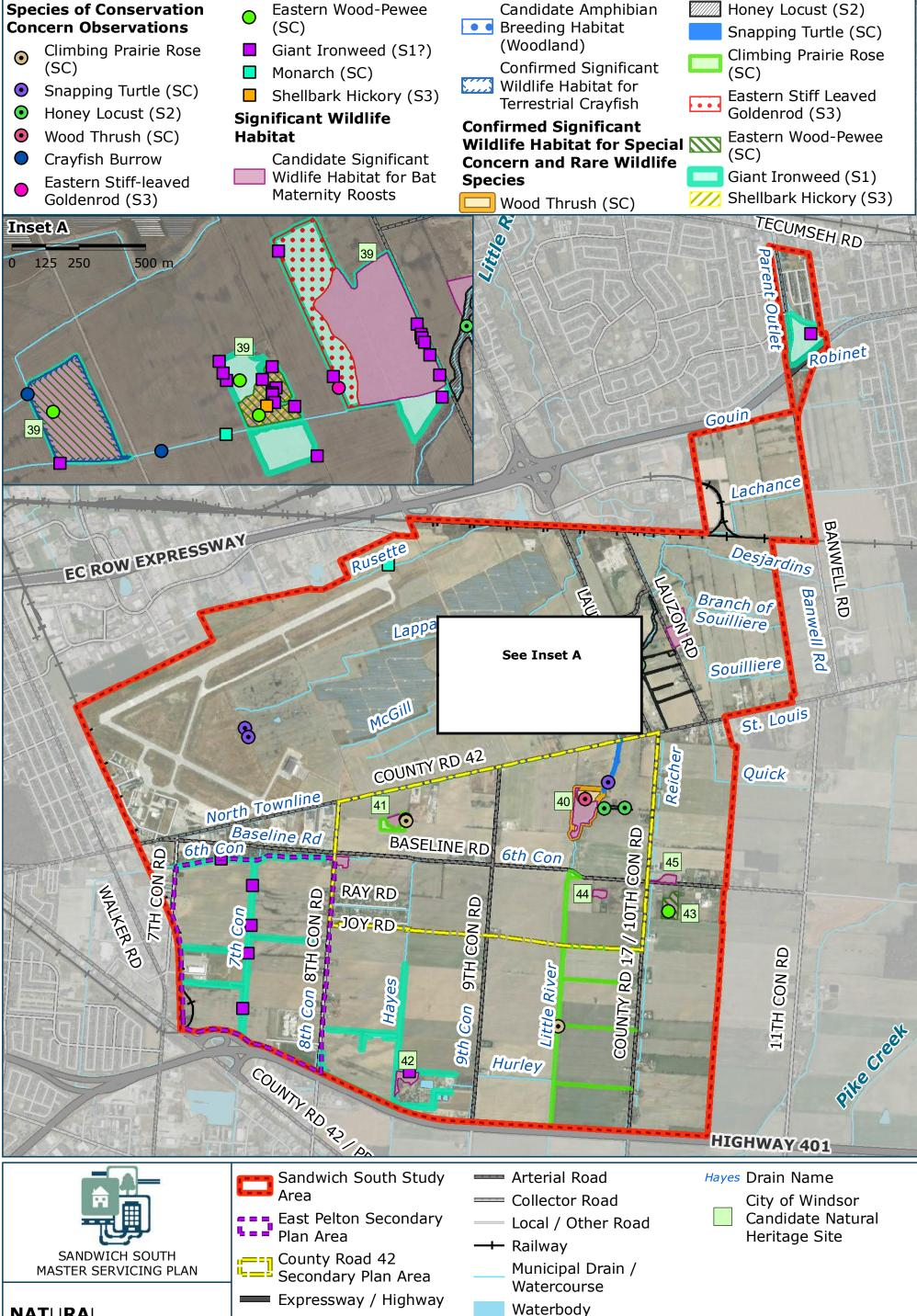
MAP CREATED BY: CV MAP CHECKED BY: LK MAP COORDINATE SYSTEM: NAD 1983 CSRS UTM Zone 17N

*DEM - CGVD28:78 DEM SURFACE DERIVED BY ERCA BASED ON MNRF LIDAR - DIGITAL TERRAIN MODEL (2016-18). COPPRIGHT ERCA, 2019. CONTAINS INFORMATION LICENSED UNDER THE OPEN GOVERNMENT LICENSE - DUTARIO. (WWW.ONTARIO.CA/PAGE/OPEN-GOVERNMENT-LICENCE-ONTARIO $\star\star2019$ Imagery - the digital map layers have been used with the express permission of the corporation of the county of essex

SCALE 1:14,000 125 250 500 m

STATUS: FINAL PROJECT: 19-9817

DATE: 2022-03-29



NATURAL **HERITAGE FEATURES**

FIGURE A4-3A

CONSULTING

MAP DRAWING INFORMATION: DATA PROVIDED BY CITY OF WINDSOR 2019, MNRF 2019, TOWN OF TECUMSEH 2019, *ESSEX REGION CONSERVATION AUTHORITY 2019, **COUNTY OF ESSEX 2019

MAP CREATED BY: CV MAP CHECKED BY: LK MAP COORDINATE SYSTEM: NAD 1983 CSRS UTM Zone 17N

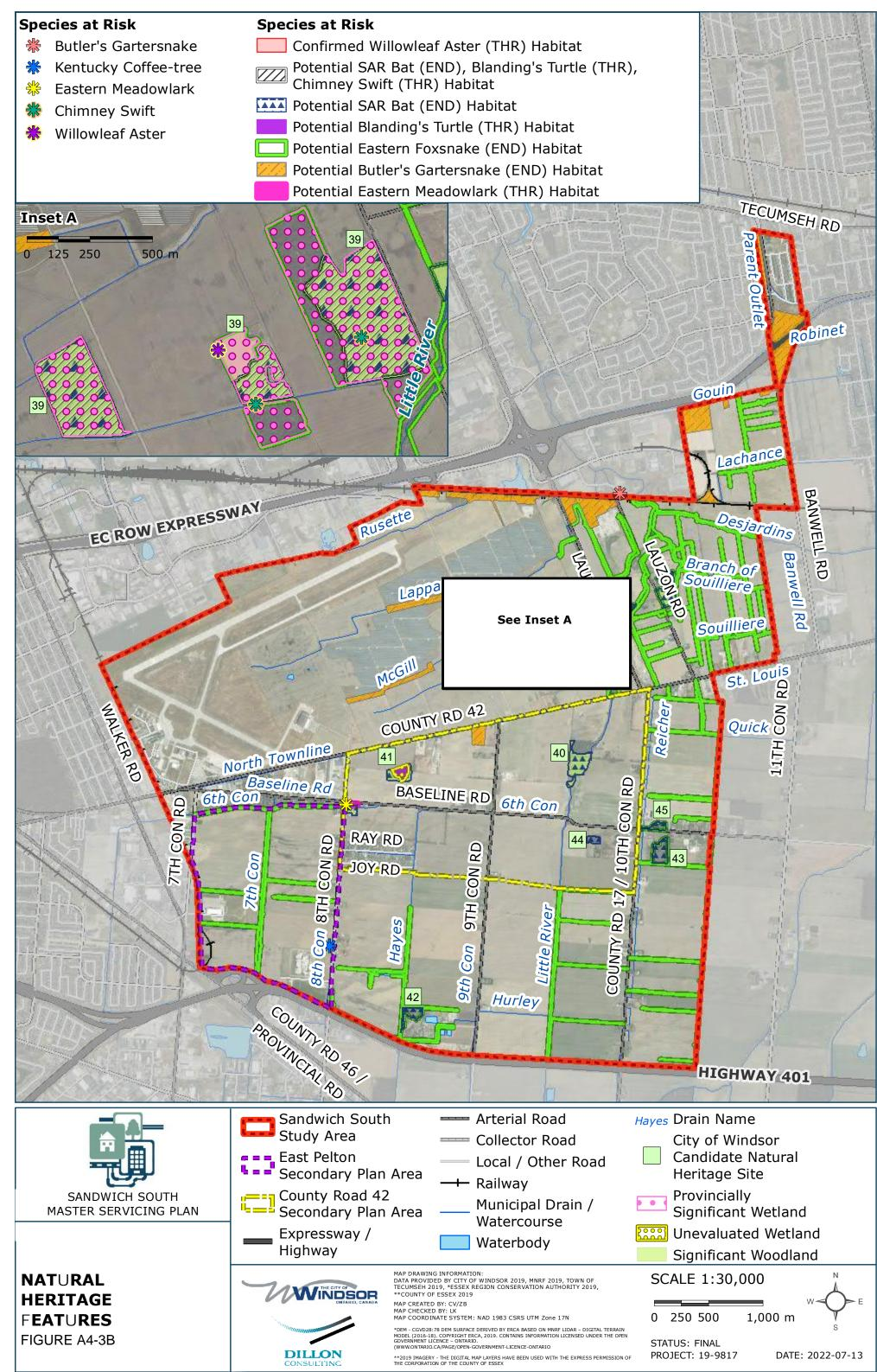
*DEM - CGVD28:78 DEM SURFACE DERIVED BY ERCA BASED ON MNRF LIDAR - DIGITAL TERRAIN MODEL (2016-18). COPYRIGHT ERCA, 2019. CONTAINS INFORMATION LICENSED UNDER THE OPEN GOVERNMENT LICENCE - ONTARIO. (WWW.ONTARIO.CA/PAGE/OPEN-GOVERNMENT-LICENCE-ONTARIO

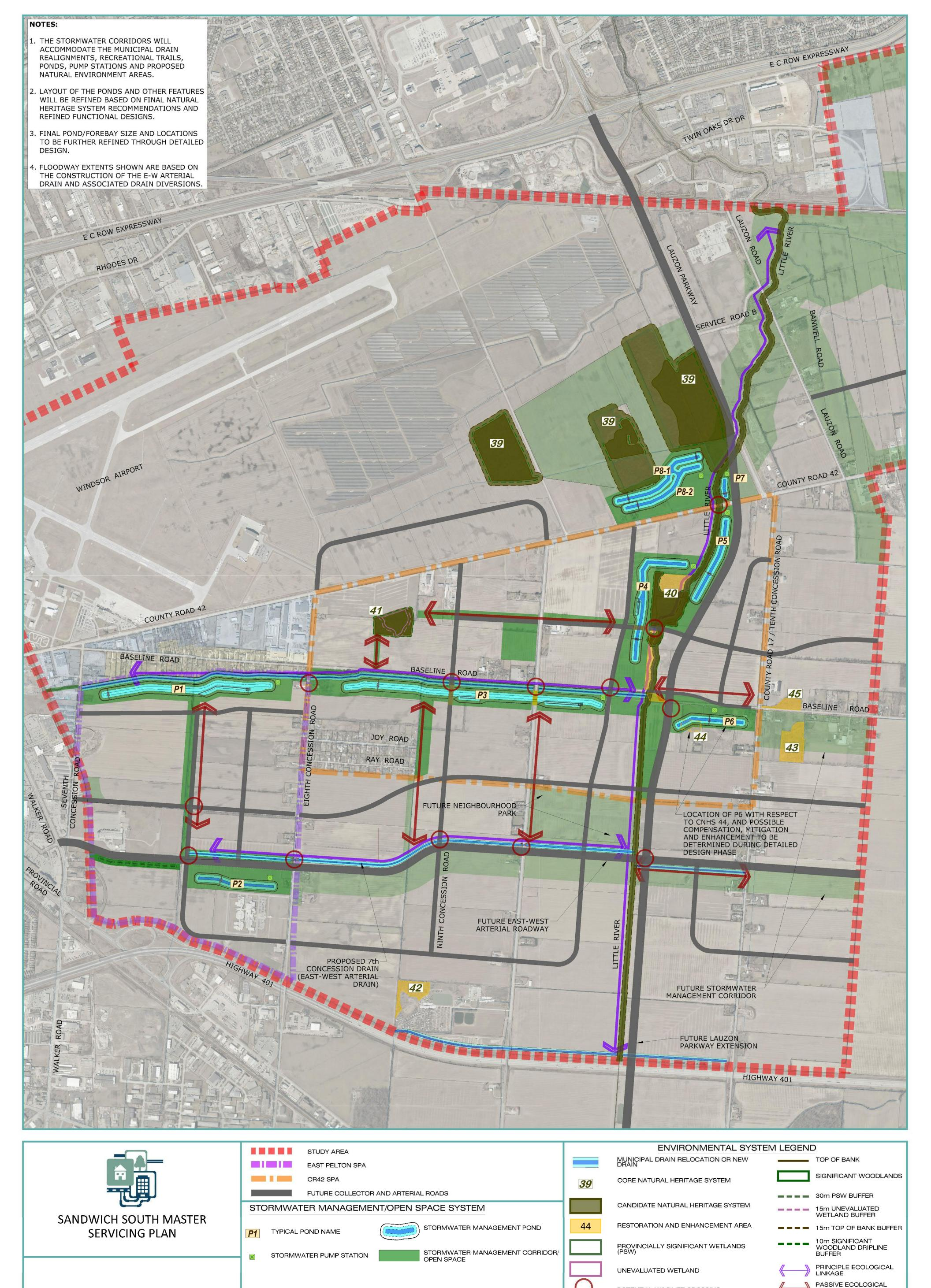
SCALE 1:30,000

250 500 1,000 m

STATUS: FINAL

PROJECT: 19-9817 DATE: 2022-03-29









MAP DRAWING INFORMATION:
DATA PROVIDED BY CITY OF WINDSOR 2019, MNRF 2019, TOWN OF
TECUMSEH 2019, *ESSEX REGION CONSERVATION AUTHORITY 2019,
**COUNTY OF ESSEX 2019

MAP CREATED BY: RBH
MAP CHECKED BY: CV
MAP COORDINATE SYSTEM: NAD 1983 CSRS UTM Zone 17N

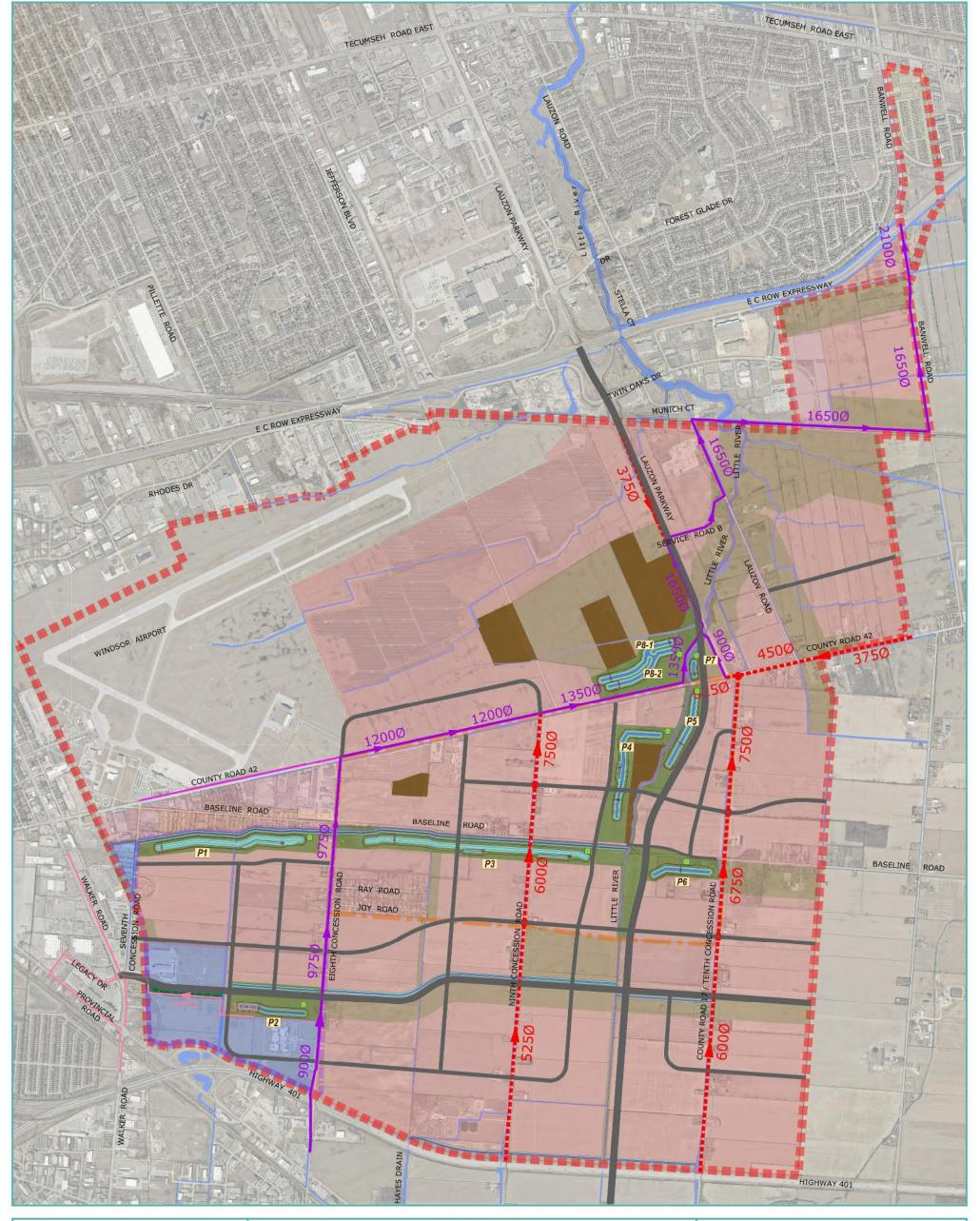
*DEM - CGVD28:78 DEM SURFACE DERIVED BY ERCA BASED ON MNRF LIDAR - DIGITAL TERRAIN MODEL (2016-18). COPYRIGHT ERCA, 2019. CONTAINS INFORMATION LICENSED UNDER THE OPEN GOVERNMENT LICENCE - ONTARIO. (WWW.ONTARIO.CA/PAGE/OPEN-GOVERNMENT-LICENCE-ONTARIO)

**2019 IMAGERY - THE DIGITAL MAP LAYERS HAVE BEEN USED WITH EXPRESS PERMISSION OF THE CORPORATION OF THE COUNTY OF ESSEX

SCALE: 1:10000 STATUS: FINAL PROJECT: 19-9817 W S

LINKAGE

POTENTIAL WILDLIFE CROSSING







P1

CR42 SPA

TRUNK STORM SEWER 1:100 YEAR FLOODWAY EXTENTS

FUTURE COLLECTOR AND ARTERIAL ROADS NATURAL HERITAGE AREA

TYPICAL POND NAME

OPEN SPACE / STORMWATER MANAGEMENT CORRIDOR PROPOSED STORM SEWER

DRAINAGE STORMWATER PUMP STATION

STORMWATER MANAGEMENT POND- PERMANENT POOL

STORMWATER MANAGEMENT POND - ACTIVE STORAGE MUNICIPAL DRAIN RELOCATION OR NEW DRAIN

LITTLE RIVER POLLUTION CONTROL PLANT DRAINAGE AREA LOU ROMANO WATER RECLAMATION PLANT DRAINAGE AREA

PROPOSED SANITARY DRAINAGE AREA EXISTING SANITARY TRUNK SEWERS (LOU

ROMANO) EXISTING SANITARY TRUNK SEWERS

PROPOSED SANITARY TRUNK SEWERS



FIGURE A5-0



CONSULTING

MAP DRAWING INFORMATION: DATA PROVIDED BY CITY OF WINDSOR 2019, MNRF 2019, TOWN OF TECUMSEH 2019, *ESSEX REGION CONSERVATION AUTHORITY 2019, **COUNTY OF ESSEX 2019 MAP CREATED BY

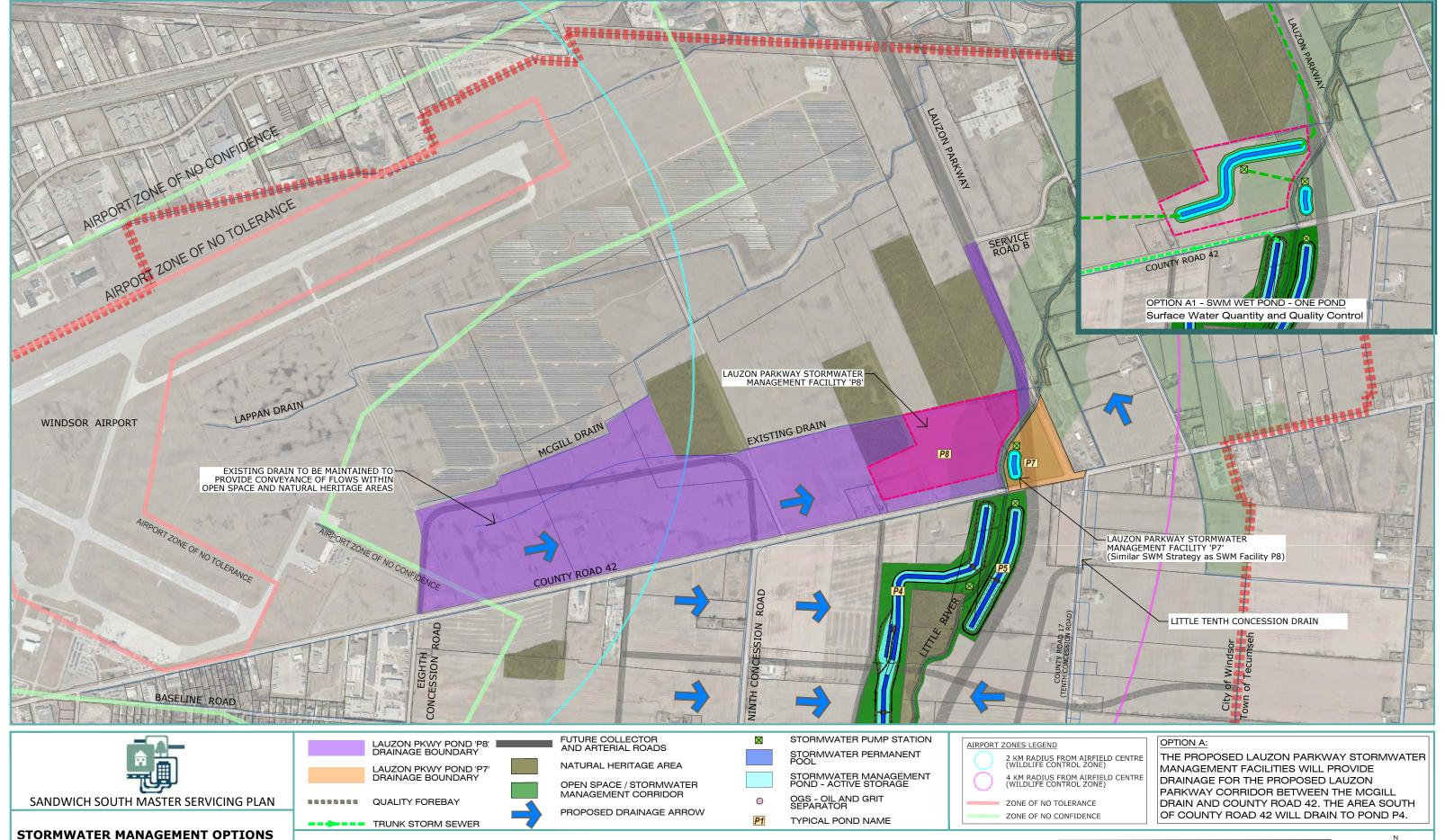
MAP CHECKED BY: MAP COORDINATE SYSTEM: NAD 1983 CSRS UTM Zone 17N

*DEM - CGVD28:78 DEM SURFACE DERIVED BY ERCA BASED ON MINRF LIDAR - DIGITAL TERRAIN MODEL (2016-18). COPYRIGHT ERCA, 2019. CONTAINS INFORMATION LICENSED UNDER THE OPEN GOVERNMENT LICENCE - ONTARIO. (WWW.ONTARIO.CA/PAGE/OPEN-GOVERNMENT-LICENCE-ONTARIO)

**2019 IMAGERY - THE DIGITAL MAP LAYERS HAVE BEEN USED WITH EXPRESS PERMISSION OF THE CORPORATION OF THE COUNTY OF ESSEX



DATE: April 19, 2023



TO SERVE AREAS NORTH OF

FIGURE A5-2A

COUNTY ROAD 42 - OPTION A



WINDSOR

MAP DRAWING INFORMATION: DATA PROVIDED BY CITY OF WINDSOR 2019, MNRF 2019, TOWN OF TECUMSER 2019, *ESSEX REGION CONSERVATION AUTHORITY 2019, **COUNTY OF ESSEX

CREATED BY: RBH
CHECKED BY: LMH
DESIGNED BY: DCR
MAP COORDINATE SYSTEM: NAD 1983 CSRS UTM Zone 17N

*DEM - CGVD28:78 DEM SURFACE DERIVED BY ERCA BASED ON MNRF LIDAR - DIGITAL TERRAIN MODEL (2016-18). COPYRIGHT ERCA, 2019. CONTAINS INFORMATION LICENSED UNDER THE OPEN GOVERNMENT

(WWW.ONTARIO.CA/PAGE/OPEN-GOVERNMENT-LICENCE-ONTARIO)

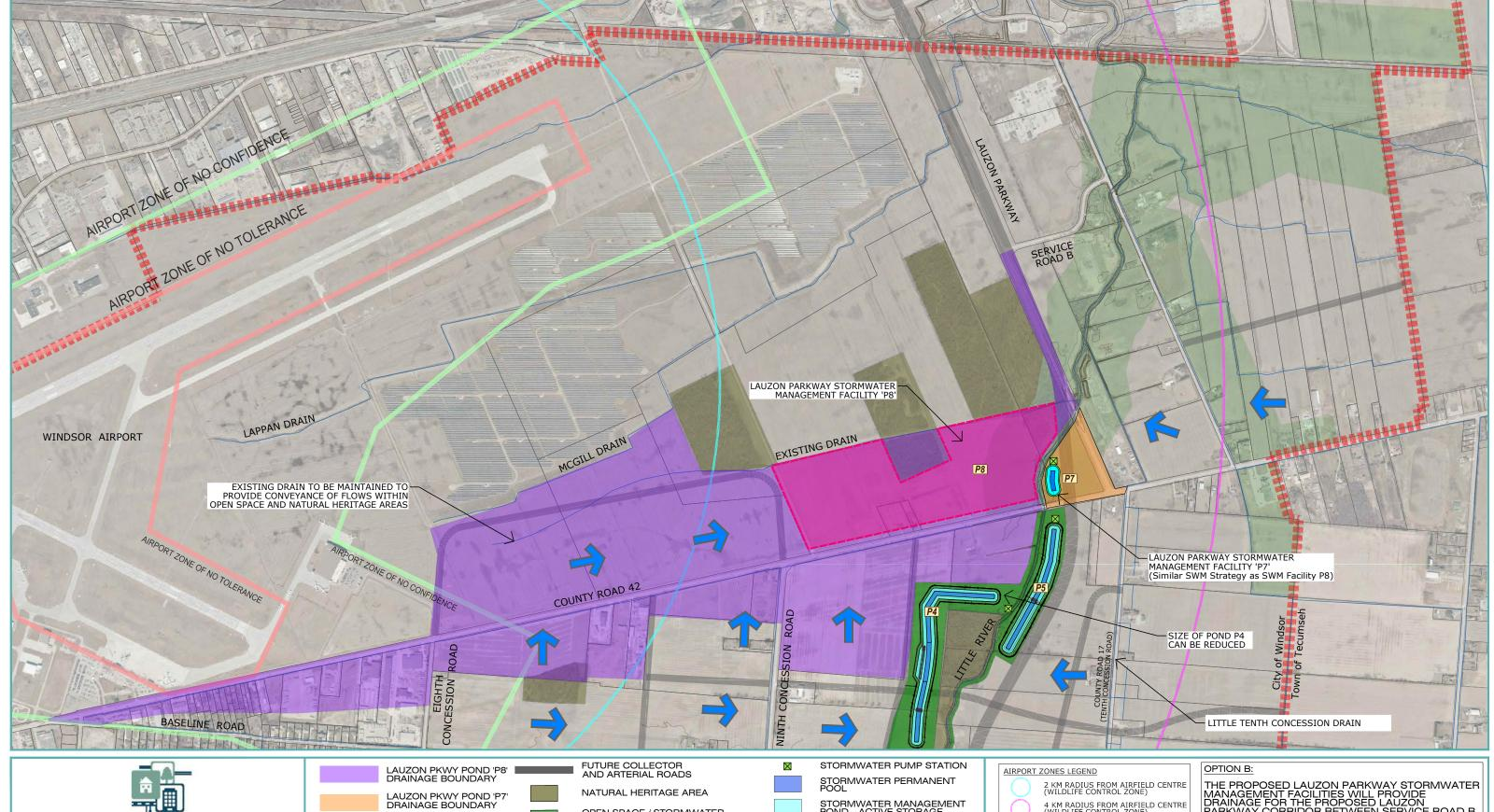
**2019 IMAGERY - THE DIGITAL MAP LAYERS HAVE BEEN USED WITH EXPRESS
PERMISSION OF THE CORPORATION OF THE COUNTY OF ESSEX



STATUS: FINAL



PROJECT: 19-9817





STORMWATER MANAGEMENT OPTIONS TO SERVE AREAS NORTH AND SOUTH OF **COUNTY ROAD 42 - OPTION B**

FIGURE A5-2B



OPEN SPACE / STORMWATER

MANAGEMENT CORRIDOR PROPOSED DRAINAGE ARROW

CREATED BY: RBH
CHECKED BY: LMH
DESIGNED BY: DCR
MAP COORDINATE SYSTEM: NAD 1983 CSRS UTM Zone 17N

P1

STORMWATER MANAGEMENT POND - ACTIVE STORAGE OGS - OIL AND GRIT SEPARATOR

TYPICAL POND NAME

2 KM RADIUS FROM AIRFIELD CENTRE (WILDLIFE CONTROL ZONE) 4 KM RADIUS FROM AIRFIELD CENTRE (WILDLIFE CONTROL ZONE)

STATUS: FINAL

ZONE OF NO TOLERANCE

THE PROPOSED LAUZON PARKWAY STORMWATER MANAGEMENT FACILITIES WILL PROVIDE DRAINAGE FOR THE PROPOSED LAUZON PARKWAY CORRIDOR BETWEEN SERVICE ROAD B AND COUNTY ROAD 42. THE AREA SOUTH OF COUNTY ROAD 42 WILL DRAIN TO THE PROPOSED LAUZON PARKWAY STORMWATER MANAGEMENT FACILITY P8.

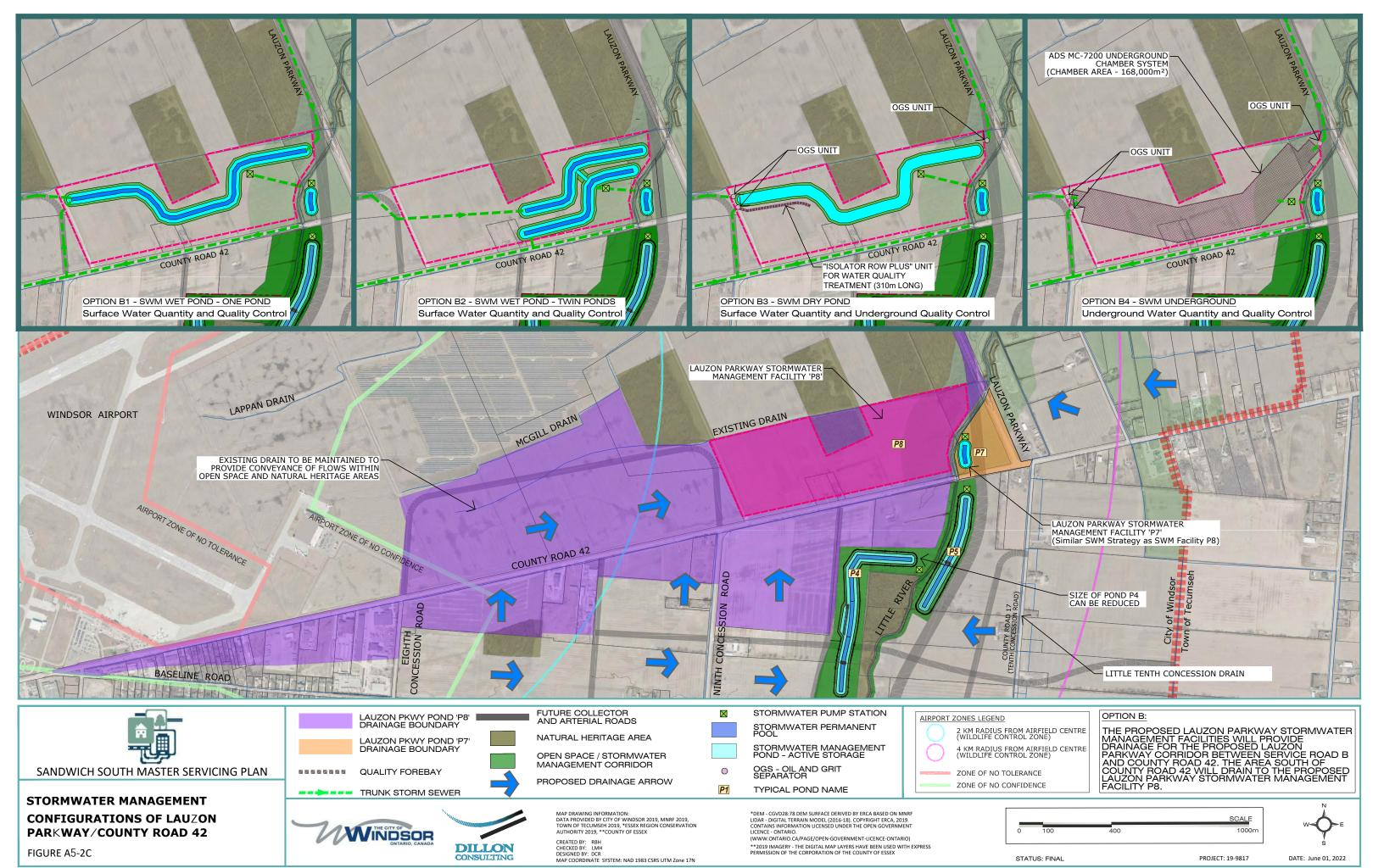
PROJECT: 19-9817

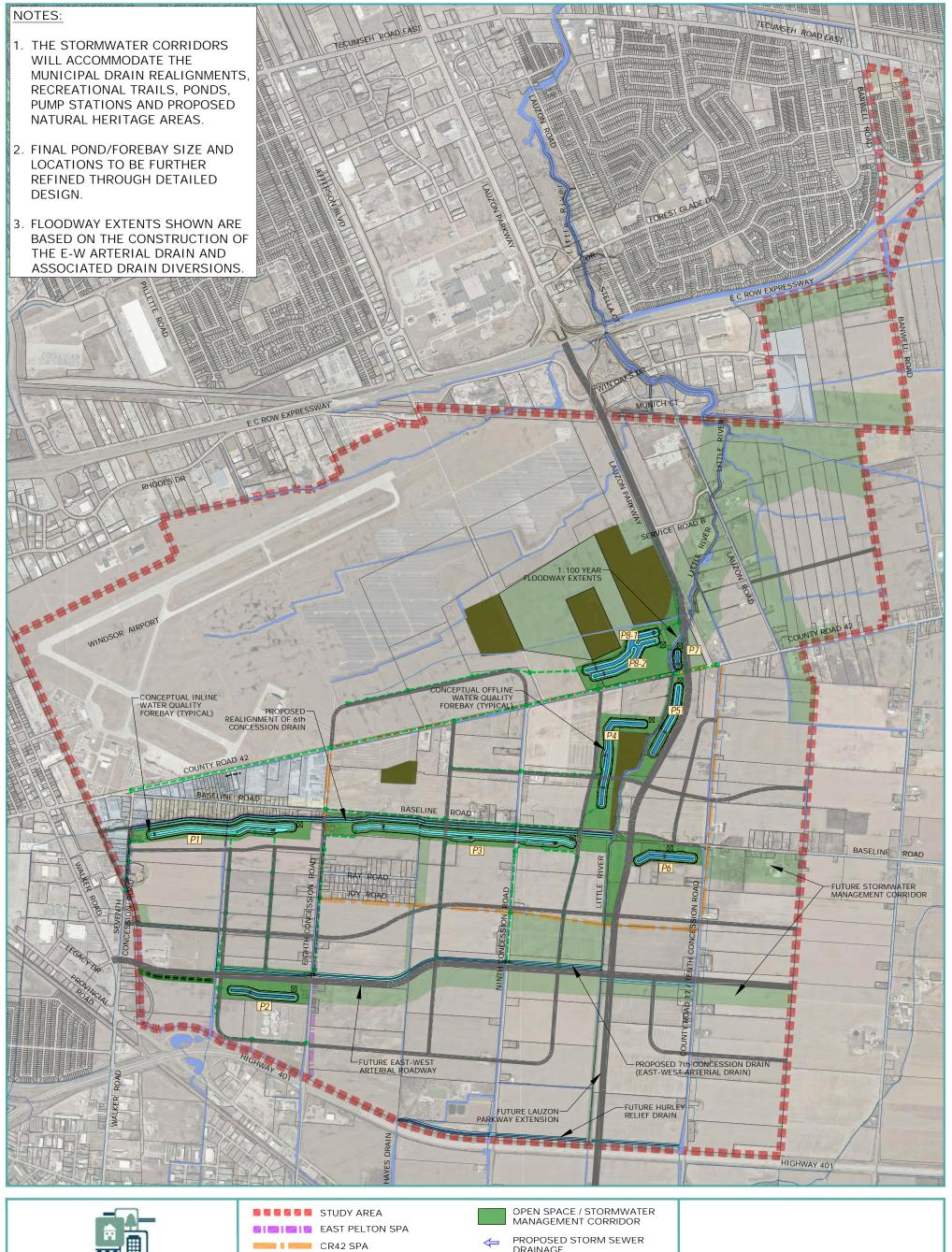
ZONE OF NO CONFIDENCE



MAP DRAWING INFORMATION:
DATA PROVIDED BY CITY OF WINDSOR 2019, MNRF 2019,
TOWN OF TECUMSEH 2019, *ESSEX REGION CONSERVATION
AUTHORITY 2019, **COUNTY OF ESSEX *DEM - CGVD28:78 DEM SURFACE DERIVED BY ERCA BASED ON MNRF LIDAR - DIGITAL TERRAIN MODEL (2016-18). COPYRIGHT ERCA, 2019. CONTAINS INFORMATION LICENSED UNDER THE OPEN GOVERNMENT

(WWW.ONTARIO.CA/PAGE/OPEN-GOVERNMENT-LICENCE-ONTARIO) **2019 IMAGERY - THE DIGITAL MAP LAYERS HAVE BEEN USED WITH EXPRESS PERMISSION OF THE CORPORATION OF THE COUNTY OF ESSEX







CR42 SPA TRUNK STORM SEWER

1:100 YEAR FLOODWAY EXTENTS FUTURE COLLECTOR AND ARTERIAL ROADS

NATURAL HERITAGE AREA

TYPICAL POND NAME

STORMWATER PUMP STATION

STORMWATER MANAGEMENT POND- PERMANENT POOL

STORMWATER MANAGEMENT POND - ACTIVE STORAGE

MUNICIPAL DRAIN RELOCATION OR NEW DRAIN

STORMWATER MANAGEMENT STRATEGY

FIGURE A5-3



DILLONCONSULTING

P1

MAP DRAWING INFORMATION: DATA PROVIDED BY CITY OF WINDSOR 2019, MNRF 2019, TOWN OF TECLIMISER JOIN, *ESSEX REGION CONSERVATION AUTHORITY 2019, **COUNTY OF ESSEX 2019

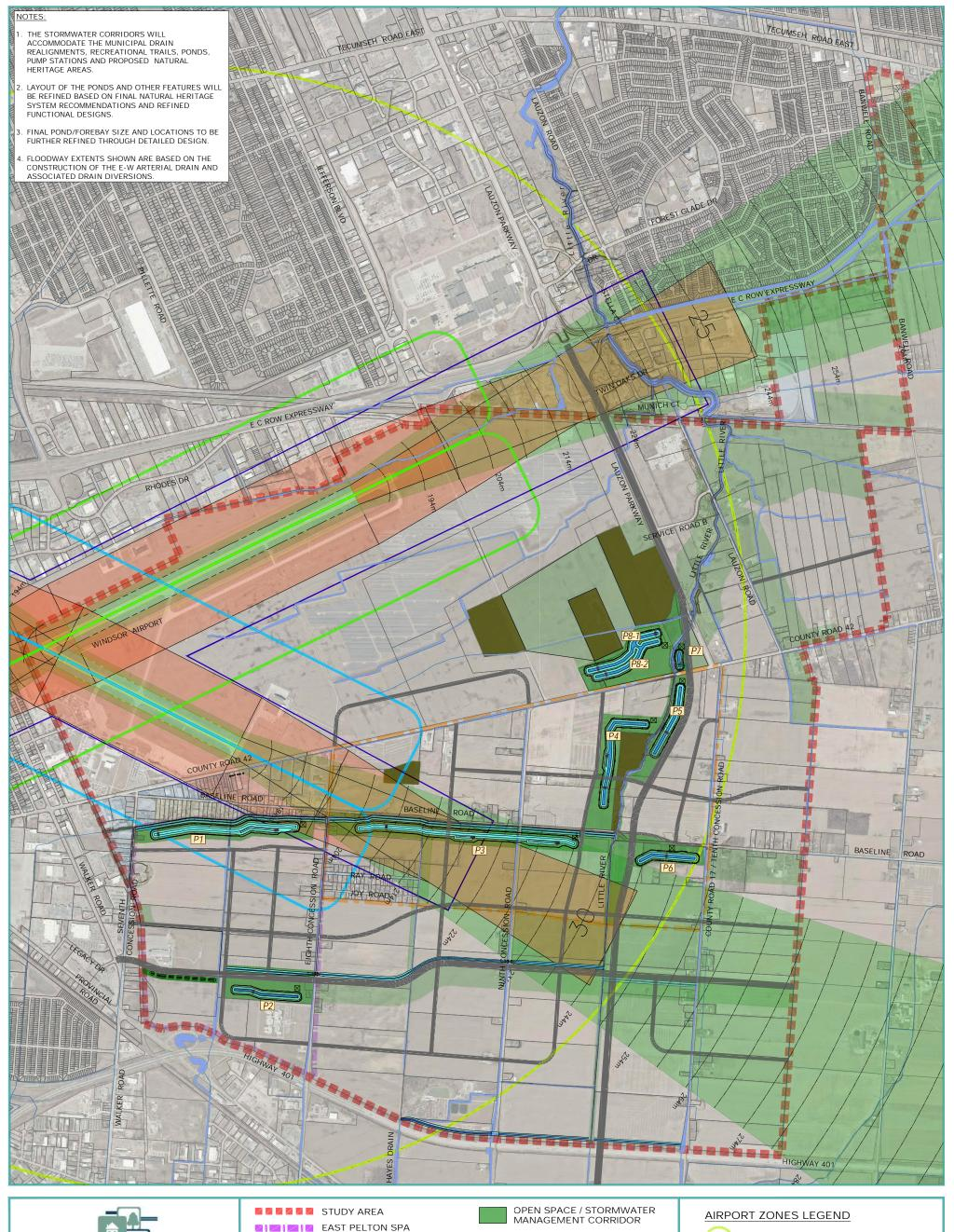
MAP CREATED BY:
MAP CHECKED BY:
MAP COORDINATE SYSTEM: NAD 1983 CSRS UTM Zone 17N

*DEM - CGVD28:78 DEM SURFACE DERIVED BY ERCA BASED ON MNRF LIDAR - DIGITAL TERRAIN MODEL (2016-18). COPYRIGHT ERCA, 2019. CONTAINS INFORMATION LICENSED UNDER THE OPEN GOVERNMENT LICENCE - ONTARIO. (WWW.ONTARIO.CA/PAGE/OPEN-GOVERNMENT-LICENCE-ONTARIO)

**2019 IMAGERY - THE DIGITAL MAP LAYERS HAVE BEEN USED WITH EXPRESS PERMISSION OF THE CORPORATION OF THE COUNTY OF ESSEX

SCALE: 1:6250 STATUS: FINAL PROJECT: 19-9817

DATE: April 18, 2023





CR42 SPA TRUNK STORM SEWER

1:100 YEAR FLOODWAY EXTENTS FUTURE COLLECTOR AND ARTERIAL ROADS

NATURAL HERITAGE AREA

TYPICAL POND NAME

STORMWATER PUMP STATION \bowtie

DRAINAGE

PROPOSED STORM SEWER

STORMWATER MANAGEMENT POND- PERMANENT POOL

STORMWATER MANAGEMENT POND - ACTIVE STORAGE

MUNICIPAL DRAIN RELOCATION OR NEW DRAIN



4 KM DIAMETER FROM AIRFIELD CENTRE (WILDLIFE CONTROL ZONE)



TYPICAL TRAFFIC PATTERN (East-West) TYPICAL TRAFFIC PATTERN



(North-South)



OBSTACLE LIMITATION SURFACES



DILLONCONSULTING

P1

MAP DRAWING INFORMATION: DATA PROVIDED BY CITY OF WINDSOR 2019, MNRF 2019, TOWN OF TECLIMISER JOIN, *ESSEX REGION CONSERVATION AUTHORITY 2019, **COUNTY OF ESSEX 2019

MAP CREATED BY: RBH MAP CHECKED BY: LMH MAP COORDINATE SYSTEM: NAD 1983 CSRS UTM Zone 17N

*DEM - CGVD28:78 DEM SURFACE DERIVED BY ERCA BASED ON MNRF LIDAR - DIGITAL TERRAIN MODEL (2016-18). COPYRIGHT ERCA, 2019. CONTAINS INFORMATION LICENSED UNDER THE OPEN GOVERNMENT LICENCE - ONTARIO. (WWW.ONTARIO.CA/PAGE/OPEN-GOVERNMENT-LICENCE-ONTARIO)

**2019 IMAGERY - THE DIGITAL MAP LAYERS HAVE BEEN USED WITH EXPRESS PERMISSION OF THE CORPORATION OF THE COUNTY OF ESSEX

SCALE: 1:12500 STATUS: FINAL PROJECT: 19-9817

DATE: April 18, 2023

AIRPORT ZONE **OVERLAY**

FIGURE A5-4

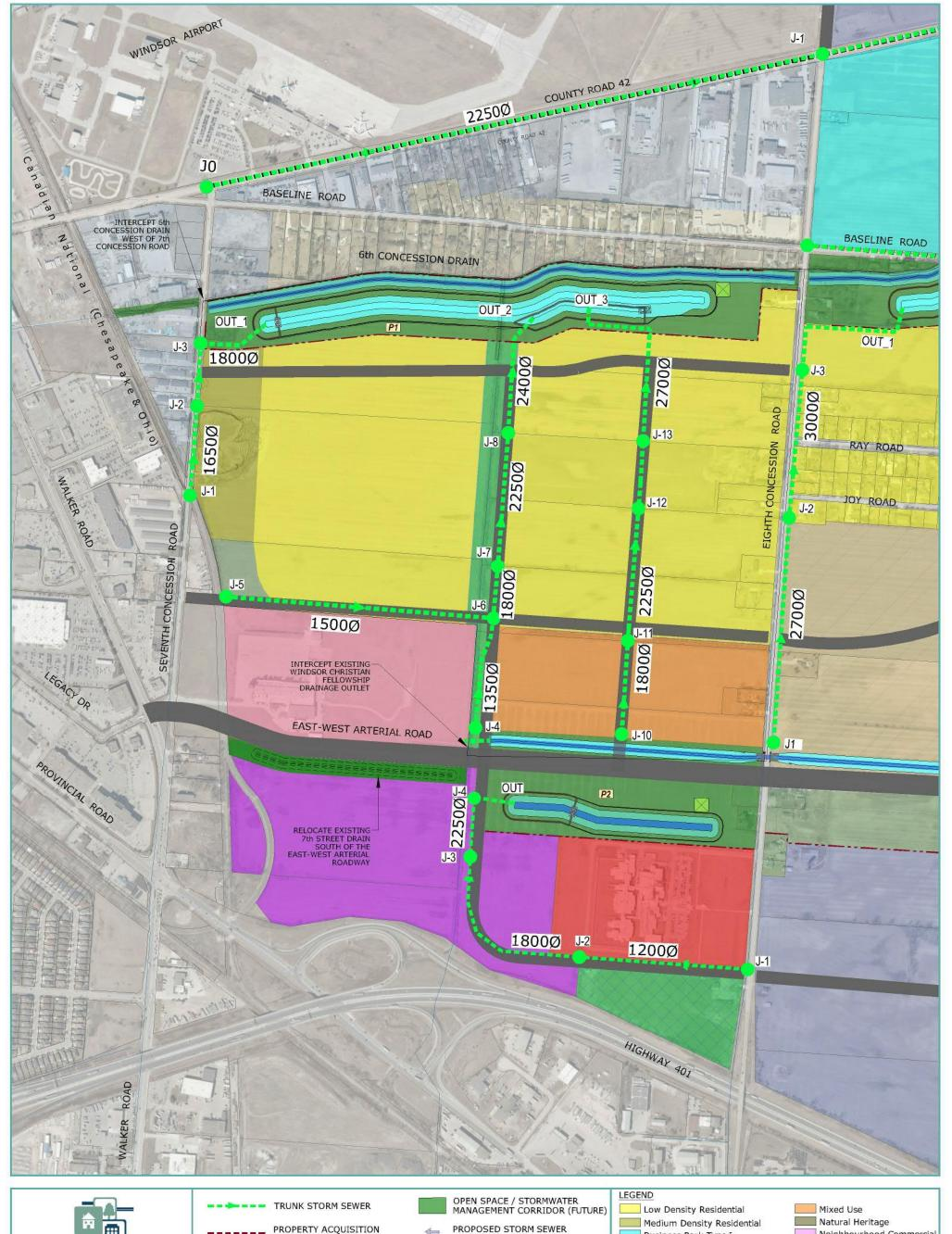




FIGURE A5-5

EAST PELTON SPA

DILLON

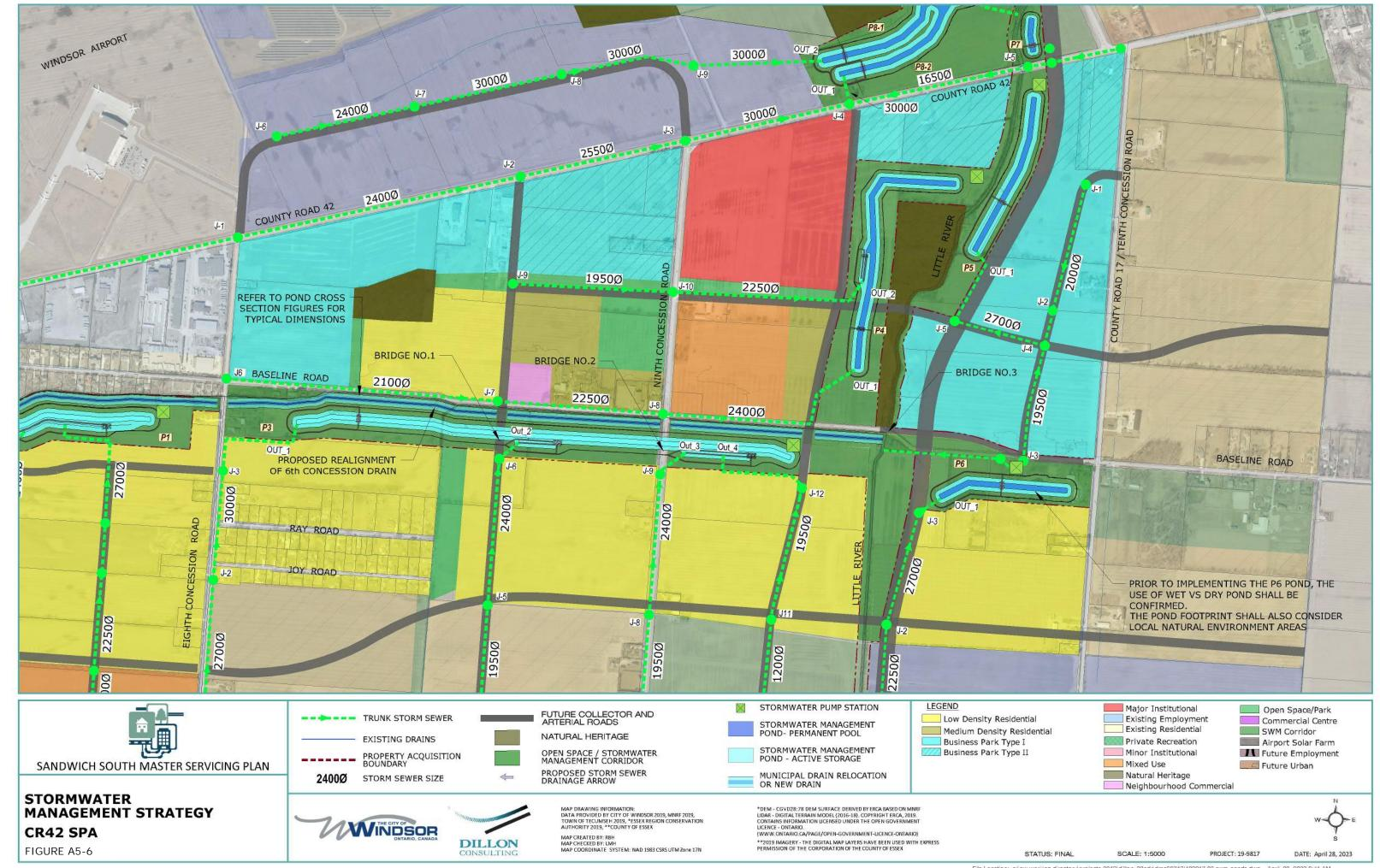
*DEM - CGVD28:78 DEM SURFACE DERIVED BY ERCA BASED ON MINRF LIDAR - DIGITAL TERRAIN MODEL.

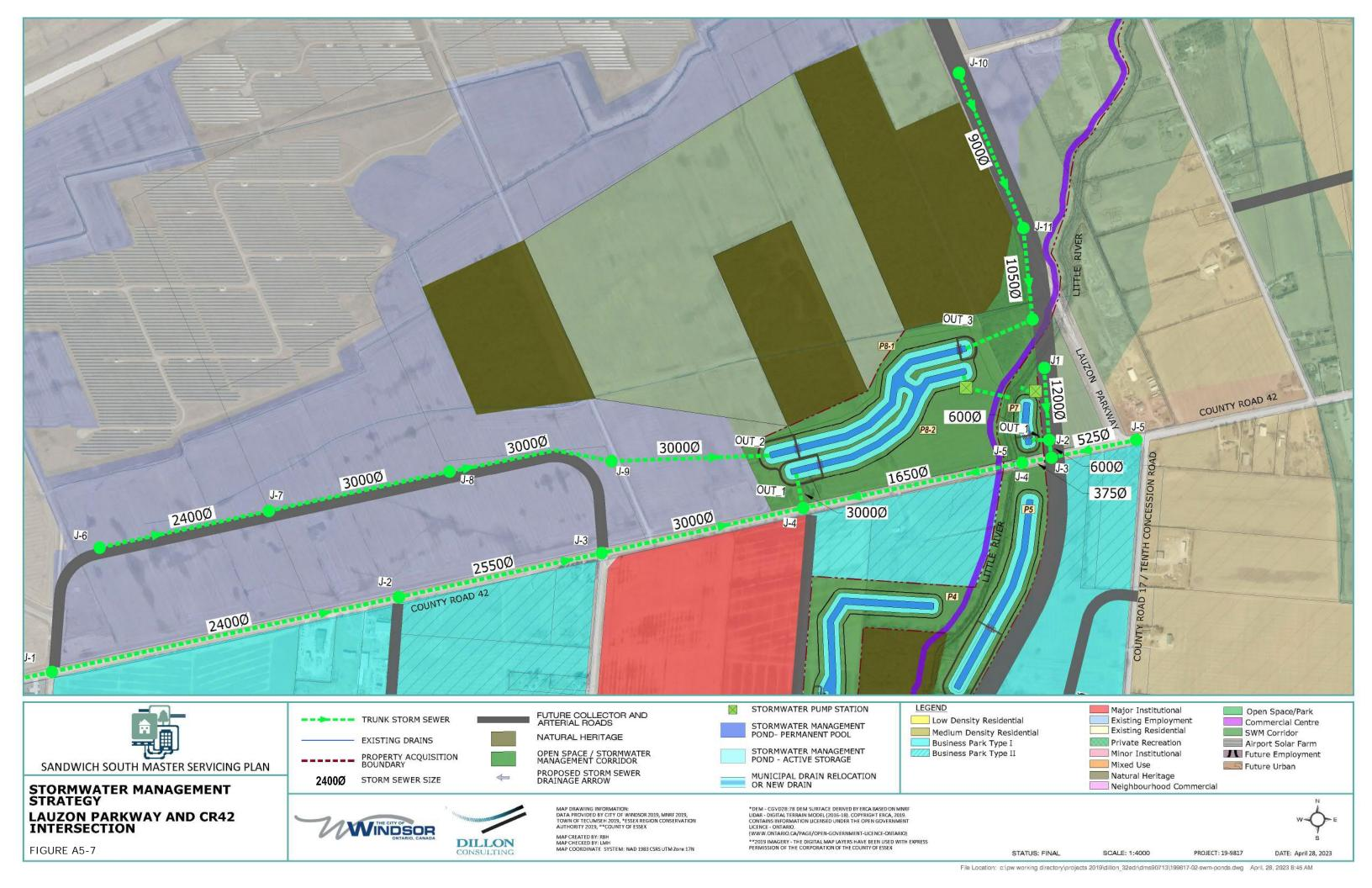
(2016-18). COPYRIGHT ERCA, 2019. CONTAINS INFORMATION LICENSED UNDER THE OPEN GOVERNMENT
LICENCE - ONTARIO. (WWW. ONTARIO CA/PAGE/OPEN-GOVERNMENT-LICENCE-ONTARIO)

**2019 IMAGERY - THE DIGITAL MAP LAYERS HAVE BEEN USED WITH EXPRESS PERMISSION OF THE
CORPORATION OF THE COUNTY OF ESSEX

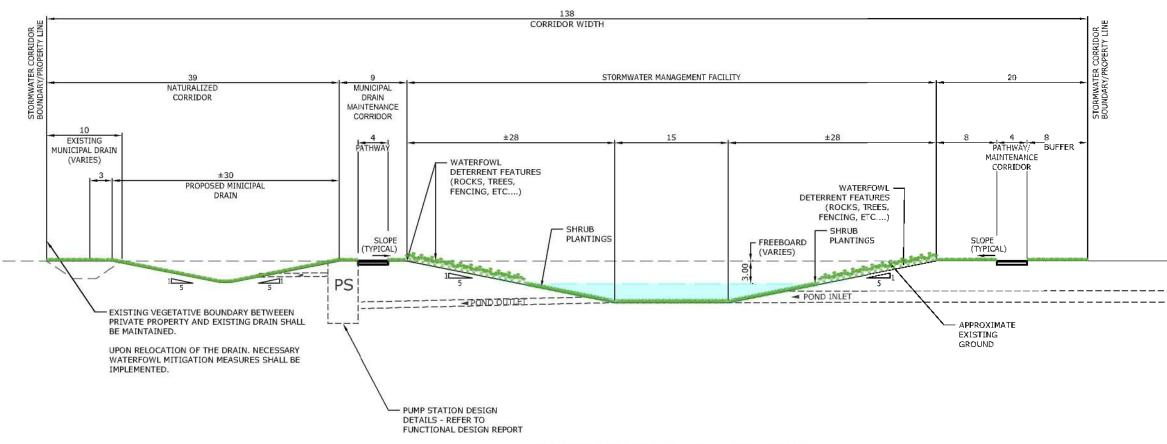
SCALE: 1:4000 STATUS: FINAL PROJECT: 19-9817

DATE: April 28, 2023





NORTH



EAST PELTON NORTH (P1)



SANDWICH SOUTH MASTER SERVICING PLAN

P1-STORMWATER MANAGEMENT CORRIDOR (DRY POND) FIGURE A5-8



STORMWATER MANAGEMENT POND - ACTIVE STORAGE

DILLON CONSULTING MAP DRAWING INFORMATION: DATA PROVIDED BY CITY OF WINDSOR 2019, MMRF 2019, TOWN OF TECUMSEH 2019, *ESSEX REGION CONSERVATION AUTHORITY 2019, **COUNTY OF ESSEX

MAP CREATED BY: DCR MAP CHECKED BY: LMH MAP COORDINATE SYSTEM: NAD 1983 CSRS UTM Zone 17N *DEM - CGVD28:78 DEM SURFACE DERIVED BY ERCA BASED ON MNRF LIDAR - DIGITAL TERRAIN MODEL (2016-18). COPYRIGHT ERCA, 2019. CONTRAINS INFORMATION LICENSED UNDER THE OPEN GOVERNMENT LICENCE - ONTARIO. (WWW.ONTARIO.CA/PAGE/OPEN-GOVERNMENT-LICENCE-ONTARIO)

(WWW.ONTARIO.CA/PAGE/OPEN-GOVERNMENT-LICENCE-ONTARIO)

**2019 IMAGERY - THE DIGITAL MAP LAYERS HAVE BEEN USED WITH
EXPRESS PERMISSION OF THE CORPORATION OF THE COUNTY OF ESSEX



WEST EAST CORRIDOR WIDTH VARIES VARIES STORMWATER MANAGEMENT FACILITY VARIES EXISTING LITTLE RIVER CORRIDOR PROPOSED CLASS II ARTERIAL RIGHT-OF-WAY CORRIDOR MUNIÇIPAL DRAIN MUNICIPAL DRAIN MAINTENANCE ±25 ±25 MAINTENANCE CORRIDOR CORRIDOR PATHWAY PATHWAY — WATERFOWL DETERRENT FEATURES (ROCKS, TREES, FENCING, ETC....) WATERFOWL -DETERRENT FEATURES (ROCKS, TREES, FENCING, ETC....) STORMWATER CORRIDOR BOUNDARY/PROPERTY LINI PLANTINGS ACTIVE STORAGE SHRUB -FREEBOARD -PLANTINGS SLOPE (TYPICAL) SLOPE (TYPICAL) (VARIES) - 1.5:1 SLOPE FOR WATERFOWL MITIGATION AND DETERRENT APPROXIMATE -EXISTING PERMANENT GROUND

CR42SPA NW (P4)



STORMWATER MANAGEMENT CORRIDOR WITH OFFLINE FOREBAY FIGURE A5-9



STORMWATER MANAGEMENT POND- PERMANENT POOL

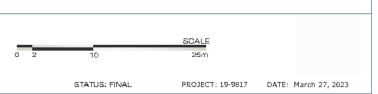
STORMWATER MANAGEMENT POND - ACTIVE STORAGE

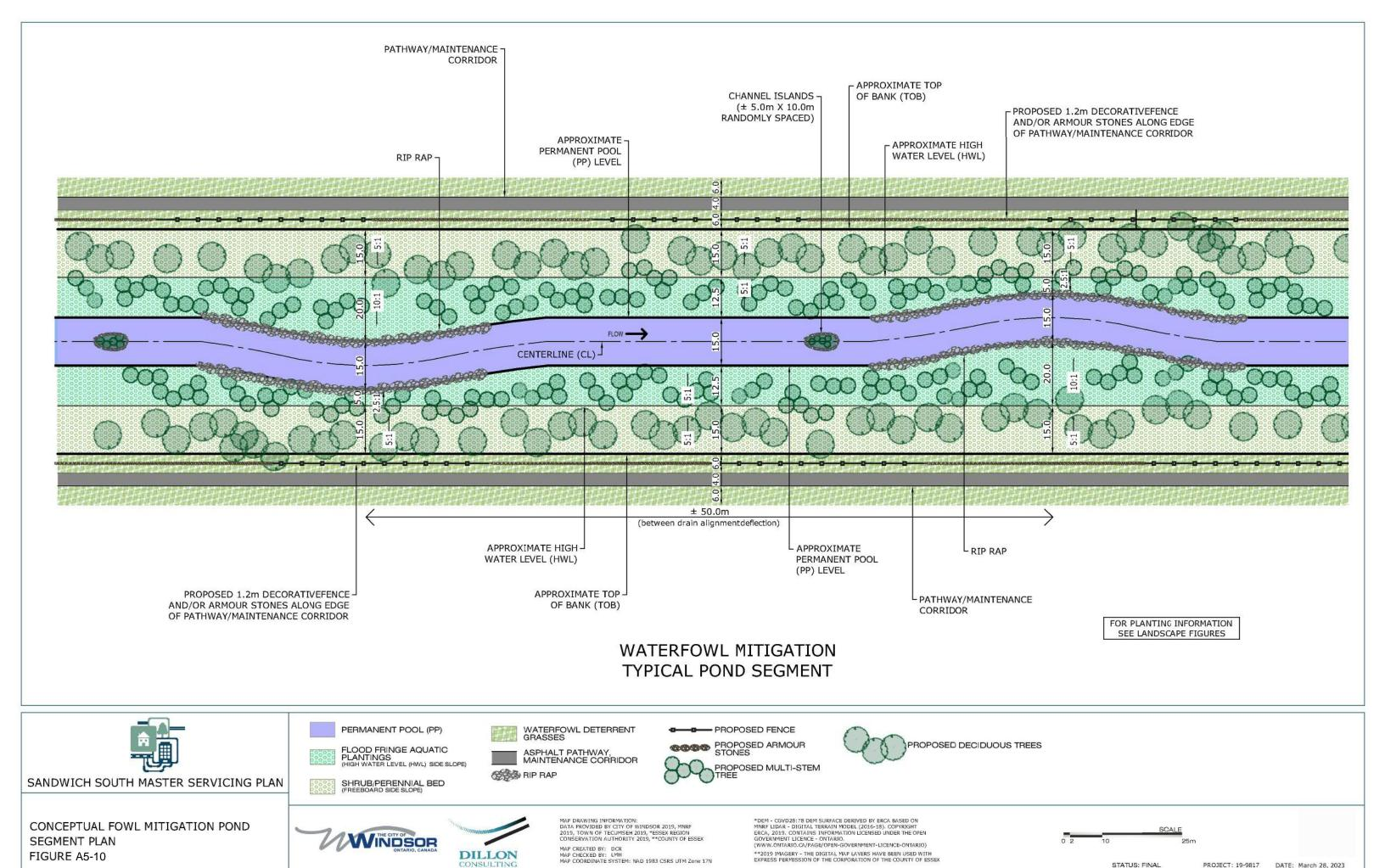
MAP DRAWING INFORMATION:
DATA PROVIDED BY CITY OF WINDSOR 2019, MNRF
2019, TOWN OF TECUNSEN 2019, *ESSEX REGION
CONSERVATION AUTHORITY 2019, **COUNTY OF ESSEX
MAP CREATED BY: DCR
MAP CHECKED BY: LMH
MAP COORDINATE SYSTEM: NAD 1983 CSRS UTM Zone 17N

TOEM - CGVID28/78 DEM SURFACE DERIVED BY ERCA BASED ON MARE LIDAR - DIGITAL TERRAIN MODEL (2016-18), COPYRIGHT ERCA, 2019. COPYRIGHT ERCA, 2019. COPYRIGHT COPYRIGHT LICENCE - OYTARIO. (WWW.OYTARIO.)

(WWW.ONTARIO.CA/PAGE/OPEN-GOVERNMENT-LICENCE-ONTARIO)

**2015 IMAGERY - THE DIGITAL MAP DAYERS HAVE BEEN USED WITH
EXPRESS PERMISSION OF THE CORPORATION OF THE COUNTY OF ESSEX

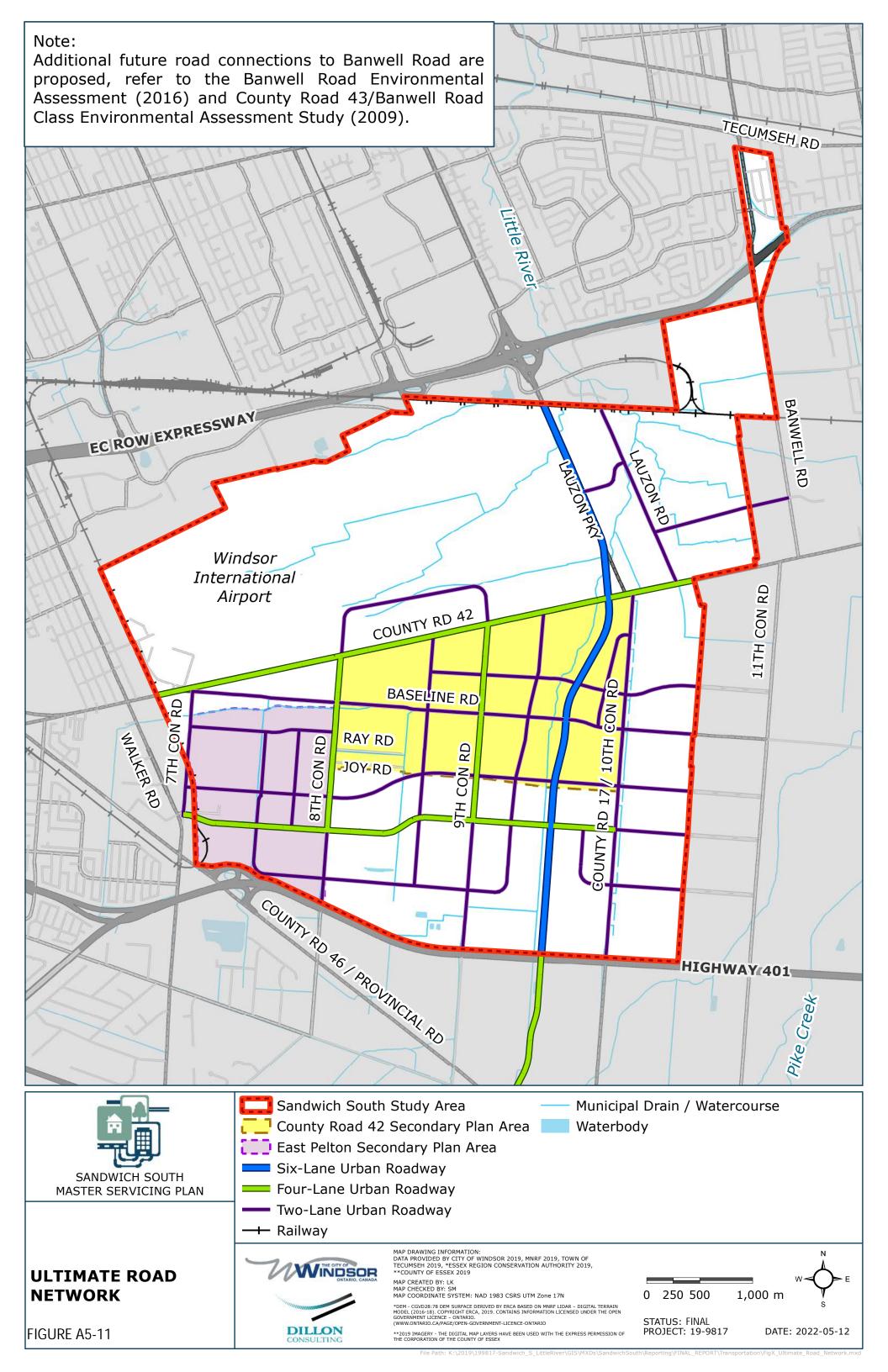


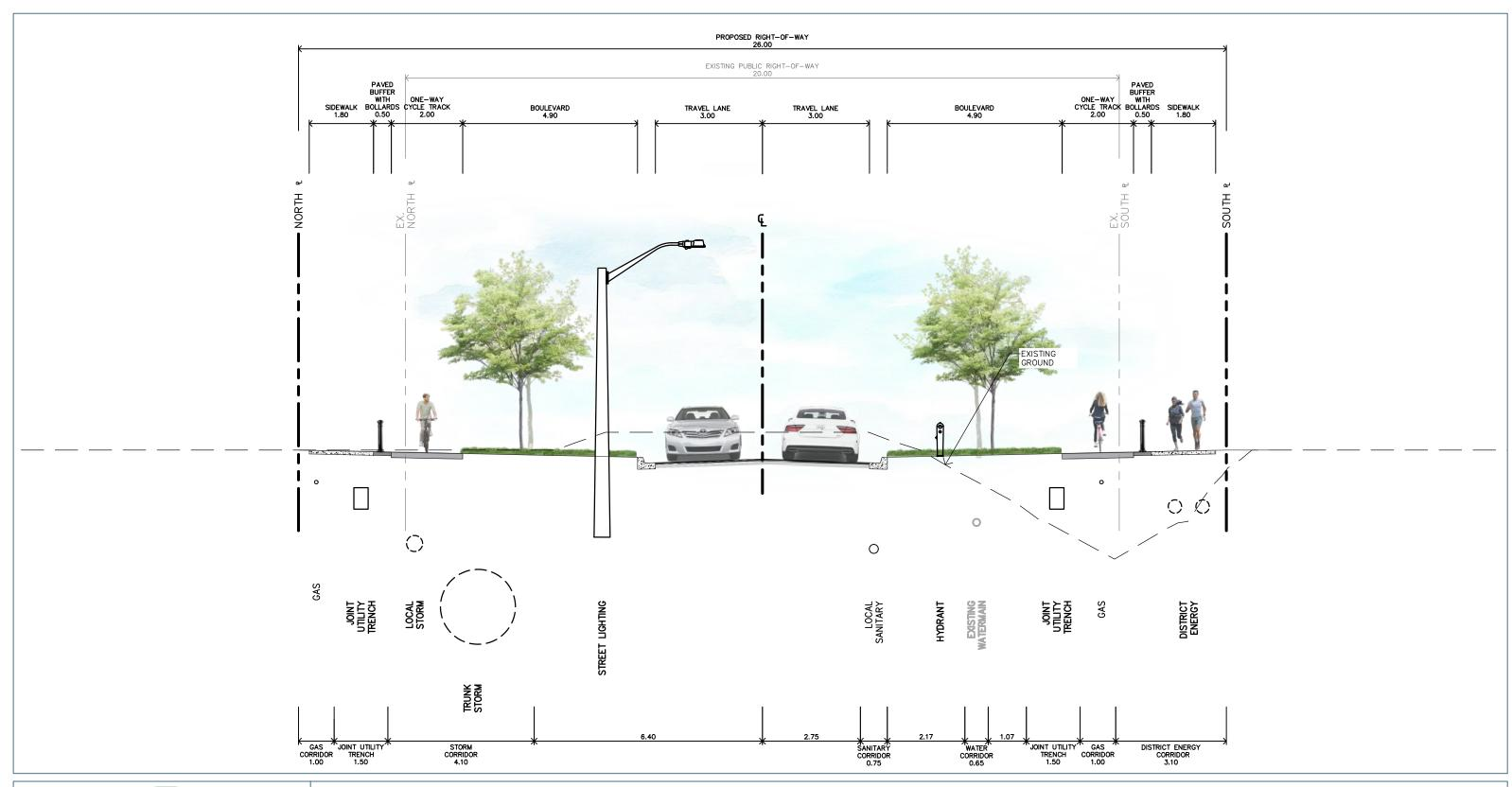


File Location: c:\pw working directory\projects 2019\32rbh\dms70974\19817-10-pic_typ swm corridor xsections_v2.dwg March, 28, 2023 6:21

PROJECT: 19-9817 DATE: March 28, 2023

STATUS: FINAL







CONCEPTUAL ROAD CROSS SECTION BASELINE ROAD EIGHTH CONCESSION ROAD TO LAUZON PARKWAY (CYCLE TRACKS & SIDEWALKS)

FIGURE A5-12




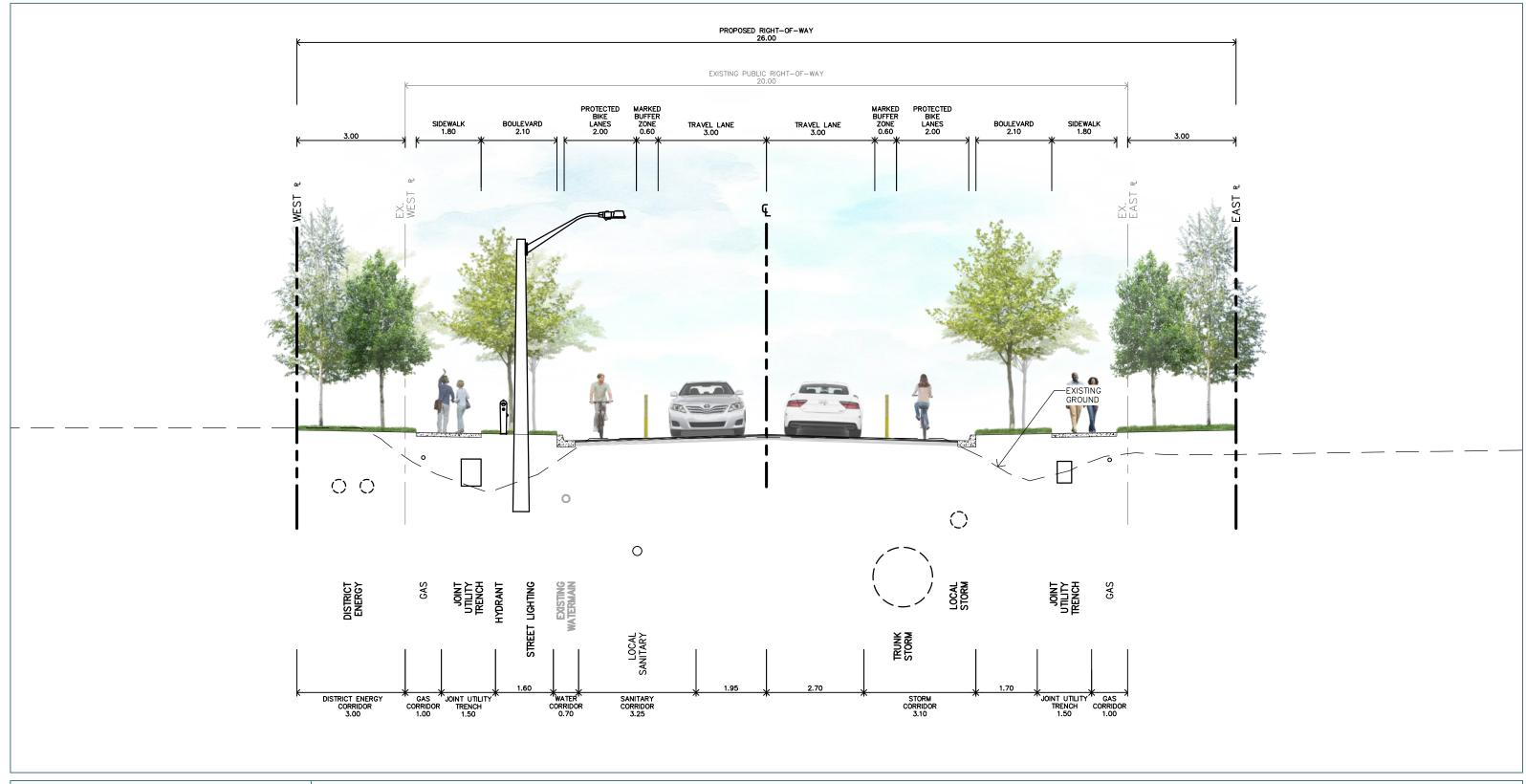
DILLON

MAP DRAWING INFORMATION: DATA PROVIDED BY CITY OF WINDSOR 2019, MNRF 2019, TOWN OF TECUMSEH 2019, *ESSEX REGION CONSERVATION AUTHORITY 2019, **COUNTY OF ESSEX

MAP CREATED BY: JTB MAP CHECKED BY: DCR MAP COORDINATE SYSTEM: NAD 1983 CSRS UTM Zone 17N

*DEM - CGVD28:78 DEM SURFACE DERIVED BY ERCA BASED ON MARF LIDAR - DIGITAL TERRAIN MODEL (2016-18). COPYRIGHT ERCA, 2019. CONTAINS INFORMATION LICENSED UNDER THE OPEN GOVERNMENT LICENCE - ONTARIO. (WWW.ONTARIO.CA/PAGE/OPEN-GOVERNMENT-LICENCE-ONTARIO) **2019 IMAGERY - THE DIGITAL MAP LAYERS HAVE BEEN USED WITH EXPRESS PERMISSION OF THE CORPORATION OF THE COUNTY OF ESSEX







CONCEPTUAL ROAD CROSS SECTION 7th CONCESSION ROAD

(WITH PROTECTED BIKE LANES & SIDEWALKS)

FIGURE A5-13



DILLONCONSULTING

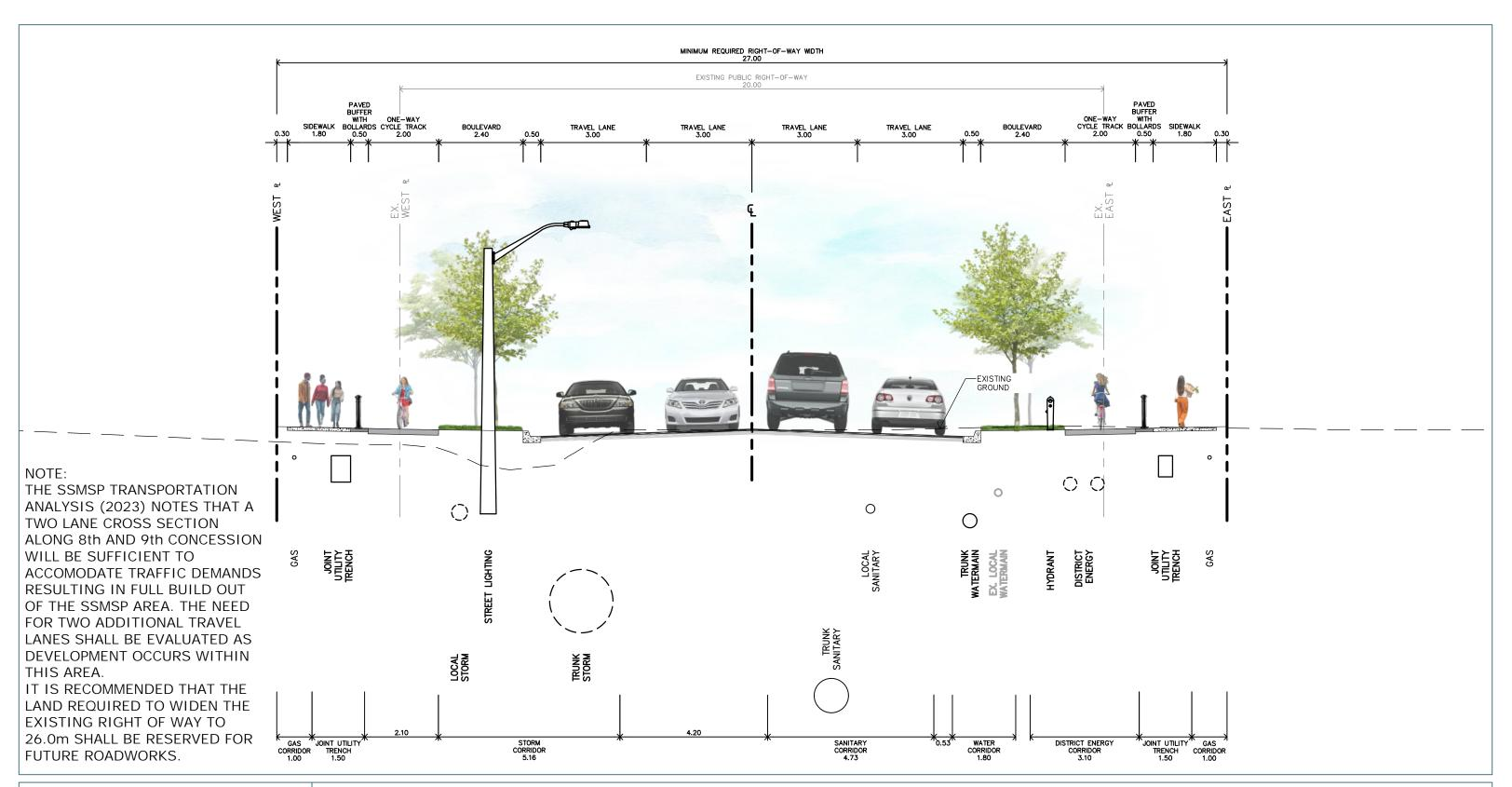
MAP DRAWING INFORMATION:
DATA PROVIDED BY CITY OF WINDSOR 2019, MNRF
2019, TOWN OF TECUMSEH 2019, *ESSEX REGION
CONSERVATION AUTHORITY 2019, **COUNTY OF ESSEX

MAP CREATED BY: JTB
MAP CHECKED BY: DCR
MAP COORDINATE SYSTEM: NAD 1983 CSRS UTM Zone 17N

*DEM - CGVD28:78 DEM SURFACE DERIVED BY ERCA BASED ON MNRF LIDAR - DIGITAL TERRAIN MODEL (2016-18). COPYRIGHT ERCA, 2019. CONTAINS INFORMATION LICENSED UNDER THE OPEN GOVERNMENT LICENCE - ONTARIO. (WWW.ONTARIO.CA/PAGE/OPEN-GOVERNMENT-LICENCE-ONTARIO)

 $**2019\ \mbox{IMAGERY}$ - THE DIGITAL MAP LAYERS HAVE BEEN USED WITH EXPRESS PERMISSION OF THE CORPORATION OF THE COUNTY OF ESSEX







CONCEPTUAL ROAD CROSS SECTION 8th CONCESSION ROAD

(CYCLE TRACKS & SIDEWALKS)

FIGURE A5-14




DILLON

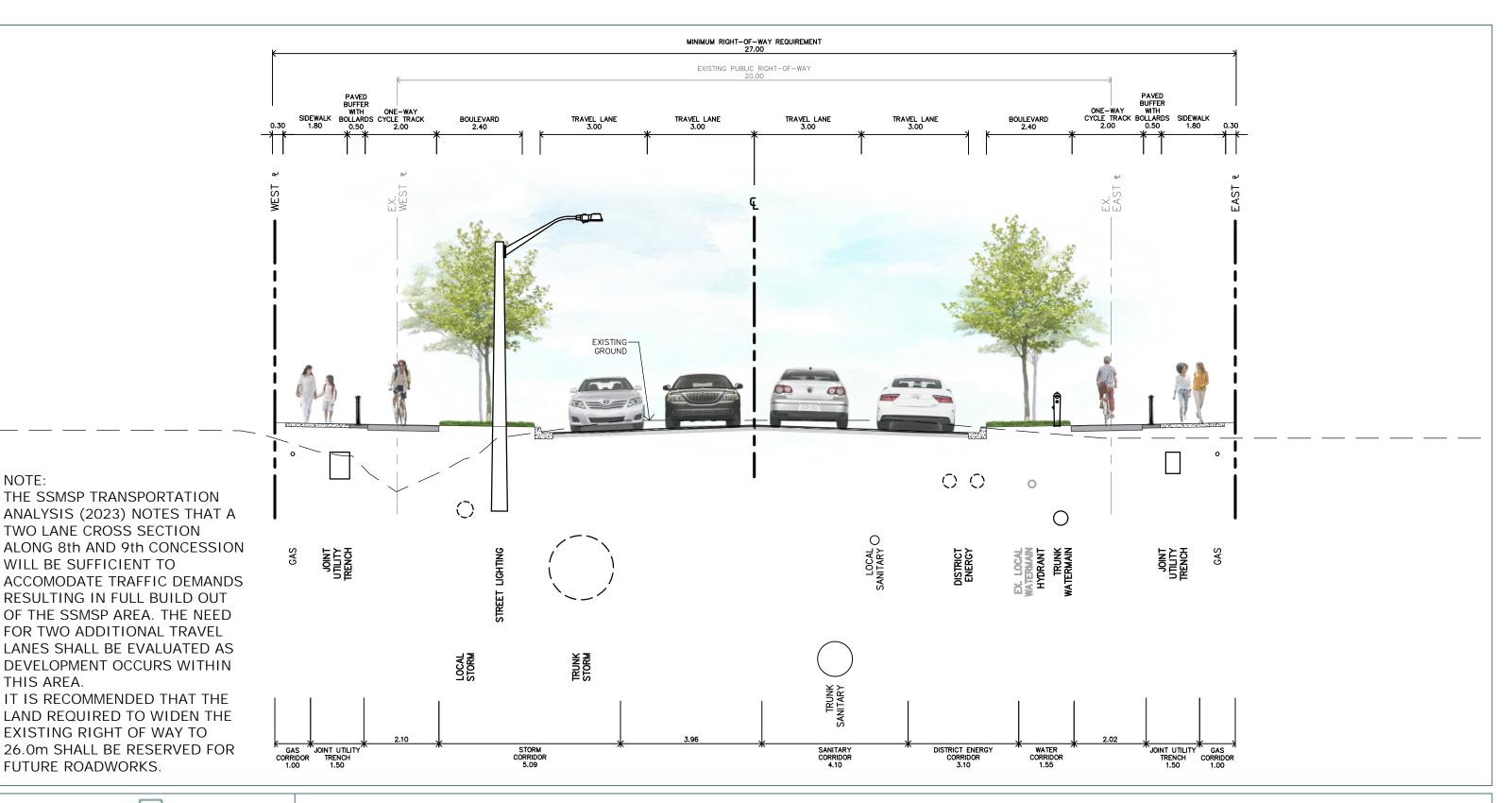
MAP DRAWING INFORMATION: DATA PROVIDED BY CITY OF WINDSOR 2019, MNRF 2019, TOWN OF TECUMSEH 2019, *ESSEX REGION CONSERVATION AUTHORITY 2019, **COUNTY OF ESSEX

MAP CREATED BY: JTB
MAP CHECKED BY: DCR
MAP COORDINATE SYSTEM: NAD 1983 CSRS UTM Zone 17N

*DEM - CGVD28:78 DEM SURFACE DERIVED BY ERCA BASED ON MNRF LIDAR - DIGITAL TERRAIN MODEL (2016-18). COPYRIGHT ERCA, 2019. CONTAINS INFORMATION LICENSED UNDER THE OPEN GOVERNMENT LICENCE - ONTARIO. (WWW.ONTARIO.CA/PAGE/OPEN-GOVERNMENT-LICENCE-ONTARIO)

GOVERNMENT LICENCE - UNITARIO.
(WWW.ONTARIO.CA/PAGE/OPEN-GOVERNMENT-LICENCE-ONTARIO)
**2019 IMAGERY - THE DIGITAL MAP LAYERS HAVE BEEN USED WITH
EXPRESS PERMISSION OF THE CORPORATION OF THE COUNTY OF ESSEX







CONCEPTUAL ROAD CROSS SECTION 9th CONCESSION ROAD

(CYCLE TRACKS & SIDEWALKS)

FUTURE ROADWORKS.

FIGURE A5-15

NOTE:

THIS AREA.




DILLON

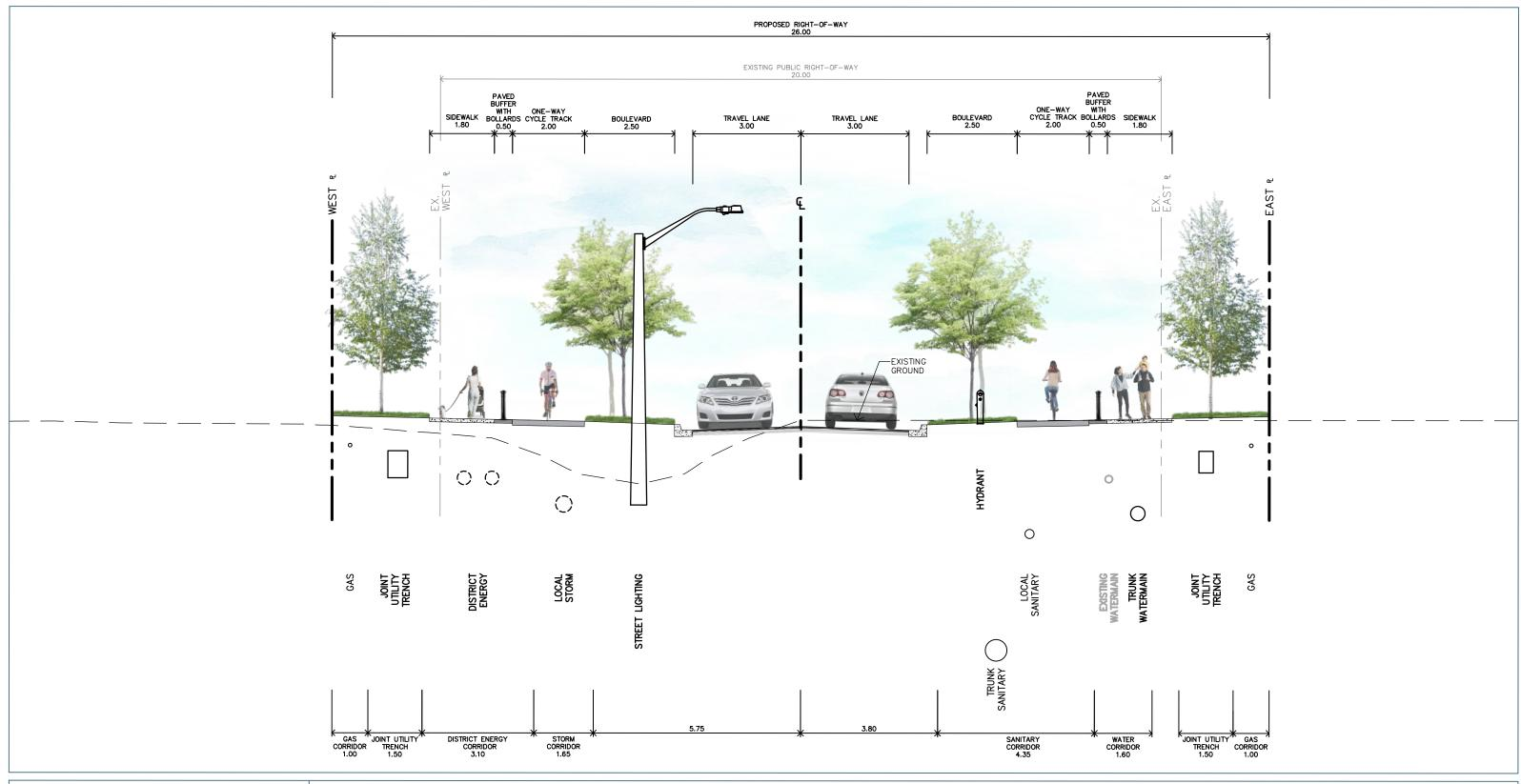
MAP DRAWING INFORMATION:
DATA PROVIDED BY CITY OF WINDSOR 2019, MNRF
2019, TOWN OF TECUMSEH 2019, *ESSEX REGION
CONSERVATION AUTHORITY 2019, **COUNTY OF ES

MAP CREATED BY: JTB
MAP CHECKED BY: DCR
MAP COORDINATE SYSTEM: NAD 1983 CSRS UTM Zone 17N

*DEM - CGVD28:78 DEM SURFACE DERIVED BY ERCA BASED ON MNRF LIDAR - DIGITAL TERRAIN MODEL (2016-18). COPYRIGHT ERCA, 2019. CONTAINS INFORMATION LICENSED UNDER THE OPEN GOVERNMENT LICENCE - ONTARIO. (WWW.ONTARIO.CA/PAGE/OPEN-GOVERNMENT-LICENCE-ONTARIO)

**2019 IMAGERY - THE DIGITAL MAP LAYERS HAVE BEEN USED WITH EXPRESS PERMISSION OF THE CORPORATION OF THE COUNTY OF ESSEX







CONCEPTUAL ROAD CROSS SECTION 10th CONCESSION ROAD (CYCLE TRACKS & SIDEWALKS)

FIGURE A5-16



DILLON

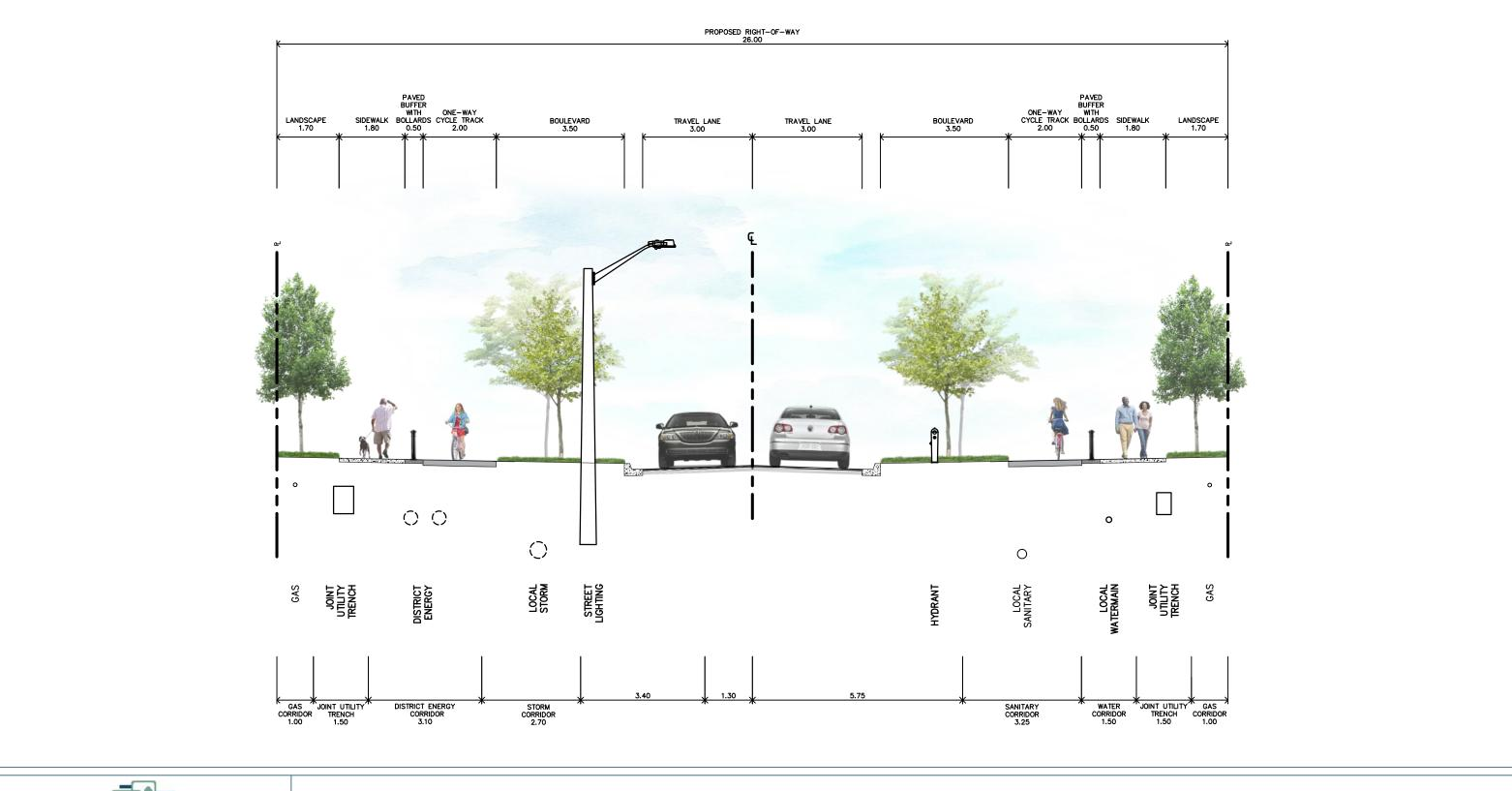
MAP DRAWING INFORMATION: DATA PROVIDED BY CITY OF WINDSOR 2019, MNRF 2019, TOWN OF TECUMSEH 2019, *ESSEX REGION CONSERVATION AUTHORITY 2019, **COUNTY OF ESSEX

MAP CREATED BY: JTB
MAP CHECKED BY: DCR
MAP COORDINATE SYSTEM: NAD 1983 CSRS UTM Zone 17N

*DEM - CGVD28:78 DEM SURFACE DERIVED BY ERCA BASED ON MNRF LIDAR - DIGITAL TERRAIN MODEL (2016-18). COPYRIGHT ERCA, 2019. CONTAINS INFORMATION LICENSED UNDER THE OPEN GOVERNMENT LICENCE - ONTARIO. (WWW.ONTARIO.CA/PAGE/OPEN-GOVERNMENT-LICENCE-ONTARIO)

**2019 IMAGERY - THE DIGITAL MAP LAYERS HAVE BEEN USED WITH EXPRESS PERMISSION OF THE CORPORATION OF THE COUNTY OF ESSEX







CONCEPTUAL ROAD CROSS SECTION CLASS II URBAN COLLECTOR OPTION 01 (CYCLE TRACKS & SIDEWALKS)

(CYCLE TRACKS & SIDEWALKS)
FIGURE A5-17



DILLON

MAP DRAWING INFORMATION: DATA PROVIDED BY CITY OF WINDSOR 2019, MNRF 2019, TOWN OF TECUMSEH 2019, *ESSEX REGION CONSERVATION AUTHORITY 2019, **COUNTY OF ESSEX

CONSERVATION AUTHORITY 2019, **COUNTY OF ESSEX

MAP CREATED BY: JTB

MAP CHECKED BY: DCR

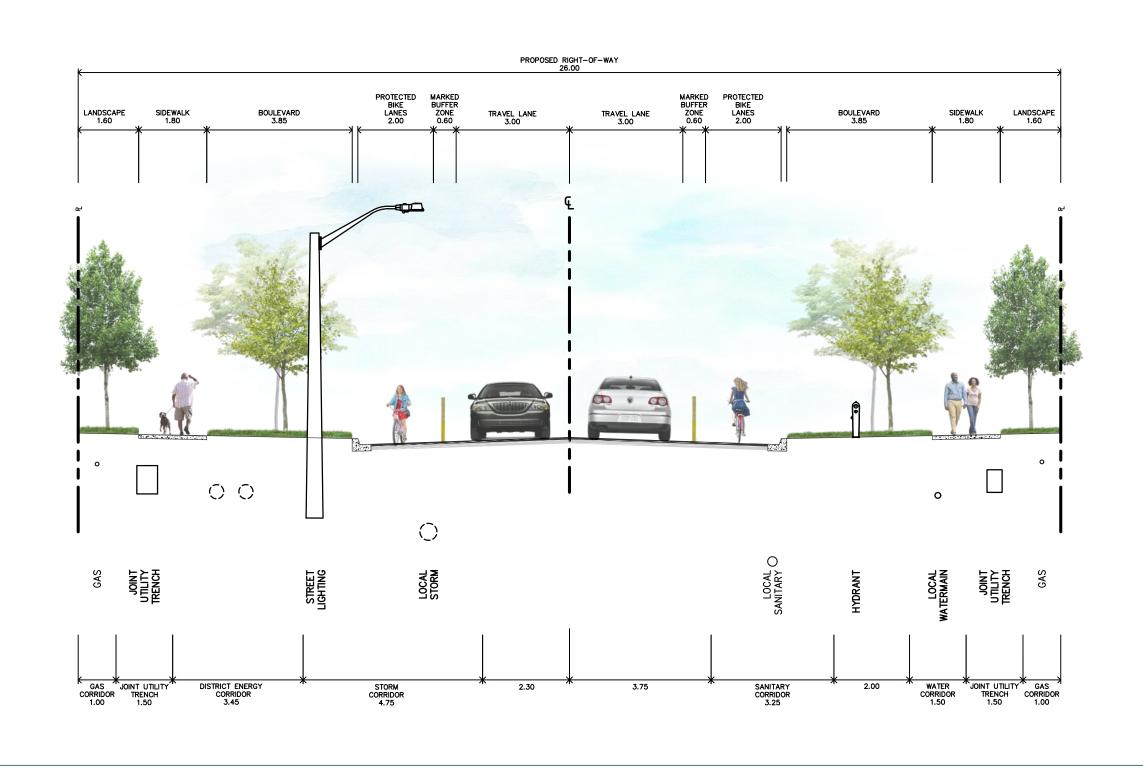
MAP COORDINATE SYSTEM: NAD 1983 CSRS UTM Zone 17N

*DEM - CGVD28:78 DEM SURFACE DERIVED BY ERCA BASED ON MNRF LIDAR - DIGITAL TERRAIN MODEL (2016-18). COPYRIGHT ERCA, 2019. CONTAINS INFORMATION LICENSED UNDER THE OPEN GOVERNMENT LICENCE - ONTARIO. (WWW.ONTARIO.CA/PAGE/OPEN-GOVERNMENT-LICENCE-ONTARIO)

(WWW.ONTARIO.CA/PAGE/OPEN-GOVERNMENT-LICENCE-ONTARIO)

**2019 IMAGERY - THE DIGITAL MAP LAYERS HAVE BEEN USED WITH
EXPRESS PERMISSION OF THE CORPORATION OF THE COUNTY OF ESSEX







CONCEPTUAL ROAD CROSS SECTION CLASS II URBAN COLLECTOR OPTION 02 (PROTECTED BIKE LANES & SIDEWALKS)

FIGURE A5-18



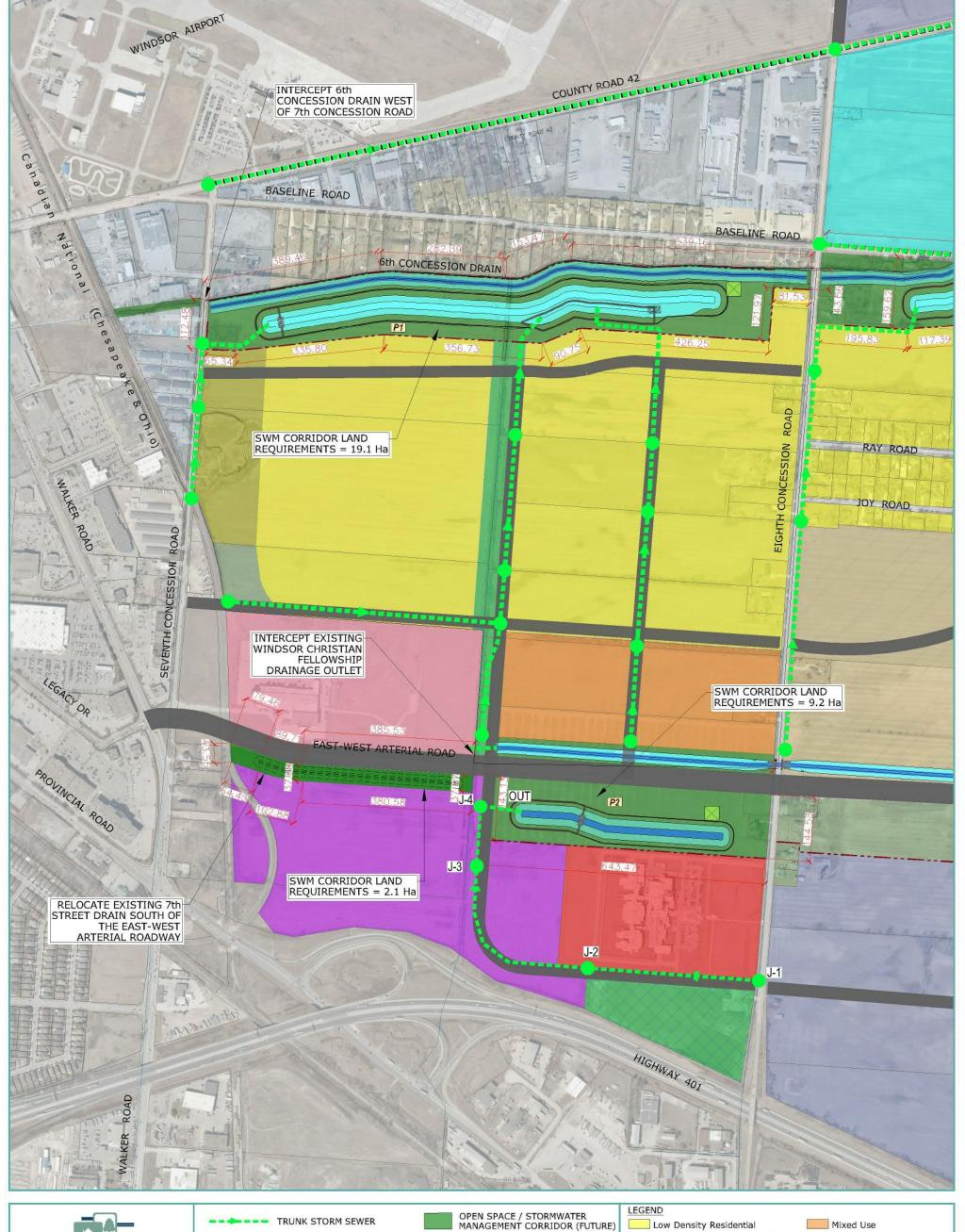
MAP DRAWING INFORMATION: DATA PROVIDED BY CITY OF WINDSOR 2019, MNRF 2019, TOWN OF TECUMSEH 2019, *ESSEX REGION CONSERVATION AUTHORITY 2019, **COUNTY OF ESSEX

MAP CREATED BY: JTB
MAP CHECKED BY: DCR
MAP COORDINATE SYSTEM: NAD 1983 CSRS UTM Zone 17N

*DEM - CGVD28:78 DEM SURFACE DERIVED BY ERCA BASED ON MNRF LIDAR - DIGITAL TERRAIN MODEL (2016-18). COPYRIGHT ERCA, 2019. CONTAINS INFORMATION LICENSED UNDER THE OPEN GOVERNMENT LICENCE - ONTARIO. (WWW.ONTARIO.CA/PAGE/OPEN-GOVERNMENT-LICENCE-ONTARIO)

**2019 IMAGERY - THE DIGITAL MAP LAYERS HAVE BEEN USED WITH EXPRESS PERMISSION OF THE CORPORATION OF THE COUNTY OF ESSEX

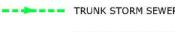






STORMWATER MANAGEMENT CORRIDOR **PROPERTY** REQUIREMENTS

FIGURE A6-1



PROPERTY ACQUISITION BOUNDARY FUTURE COLLECTOR AND ARTERIAL ROADS

NATURAL HERITAGE

EXISITING DRAINS STORM SEWER SIZE 2400Ø

OPEN SPACE / STORMWATER MANAGEMENT CORRIDOR (FUTURE) PROPOSED STORM SEWER DRAINAGE

STORMWATER PUMP STATION STORMWATER MANAGEMENT POND- PERMANENT POOL

STORMWATER MANAGEMENT POND - ACTIVE STORAGE MUNICIPAL DRAIN RELOCATION OR Medium Density Residential Business Park Type I Business Park Type II Major Institutional Existing Employment

Existing Residential Private Recreation Minor Institutional

Natural Heritage Neighbourhood Commercial Open Space/Park Commercial Centre SWM Corridor Airport Solar Farm Future Employment

Future Urban



DILLON

MAP DRAWING INFORMATION:
DATA PROVIDED BY CITY OF WINDSOR 2019, MNRF 2019, TOWN OF
TECUMSER 1919, **ESSEX REGION CONSERVATION AUTHORITY 2019,
**COUNTY OF ESSEX 2019

MAP CREATED BY: RBH MAP CHECKED BY: LMH MAP COORDINATE SYSTEM: NAD 1983 CSRS UTM Zone 17N

"DEM - CGVD28:78 DEM SURFACE DERIVED BY ERCA BASED ON MINRF LIDAR - DIGITAL TERRAIN MODEL (2016-18). COPYRIGHT ERCA, 2019. CONTAINS INFORMATION LICENSED UNDER THE OPEN GOVERNMENT LICENCE - ONTARIO. (WWW.ONTARIO.CA/PAGE/OPEN-GOVERNMENT-LICENCE-ONTARIO)

**2019 IMAGERY - THE DIGITAL MAP LAYERS HAVE BEEN USED WITH EXPRESS PERMISSION OF THE CORPORATION OF THE COUNTY OF ESSEX

NEW DRAIN

SCALE: 1:4000 STATUS: FINAL PROJECT: 19-9817

DATE: May 08, 2023

