

TRANSPORTATION PLANNING

June 1, 2022

RE: APPROVAL POLL Traffic Calming Plan – Matchette Road (Broadway Street to Sprucewood Avenue)

Dear Resident,

We heard your concerns about the traffic safety on Matchette Road. As a result, a Public Information Centre (PIC) was held to present a draft traffic calming plan to the public for feedbacks on Tuesday February 1, 2022. Below are the main features for traffic calming that we have proposed:

Traffic Calming Features	
Radar Feedback Signs	 Downstream of both the North and Southbound traffic on Matchette Road
Peripheral Transverse Bars	Installed near: i. Sprucewood and Matchette Road Intersection ii. Chappus Street and Matchette Road Intersection
Total Estimated Cost for Traffic Calming: \$30,000	

The plan will be brought forward to Council for consideration if the required level of residential approval described below is reached:

• A minimum of 50% of the households and commercial properties must respond within the polling area, and from this 60% must indicate their support for the Traffic Calming Plan.

Project related information including this document will be maintained on the City website at www.citywindsor.ca, search word: traffic calming.

To determine the level of support, we are asking neighborhood residents and property owners to respond by completing our survey online at https://tiny.one/matchettesurvey.

Alternatively, you can vote by calling 311:

- Identify that you are calling about the Matchette Road traffic calming plan
- Provide your name and address
- Indicate whether you support the traffic calming plan

Note that the City's 311 Call Centre is open from 8:00 a.m. to 5:00 p.m., Monday to Friday. The survey will be open until **July 3, 2022** (Only one vote per household will be considered).

If you have further comments or questions on this project, please do not hesitate to contact Seun Daniel Oluwajana, Transportation Planning Coordinator, at 519-255-6267, ext. 6463 at your convenience.

Yours Truly, Jeff Hagan, P. Eng, PTOE Transportation Planning Senior Engineer cc: Chief Building Official, Ward 1 Councilor

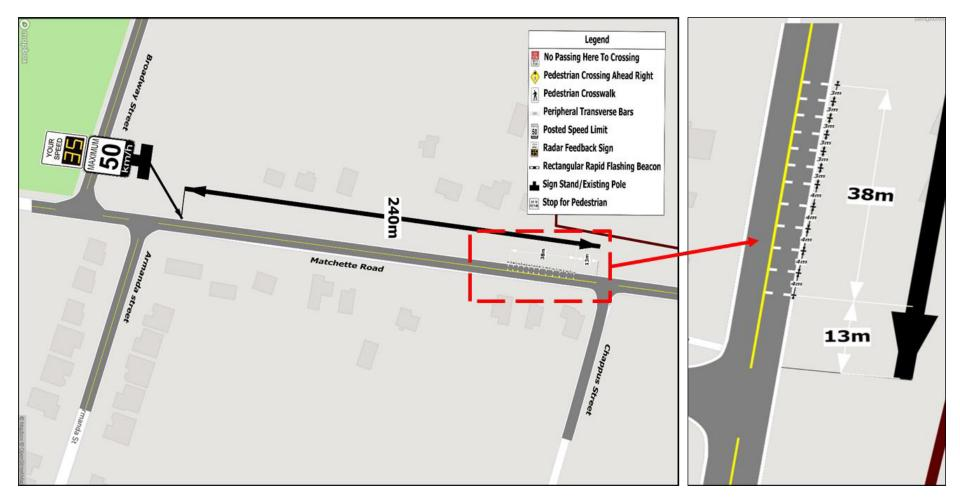


Figure 1. Matchette Road at Chappus Street

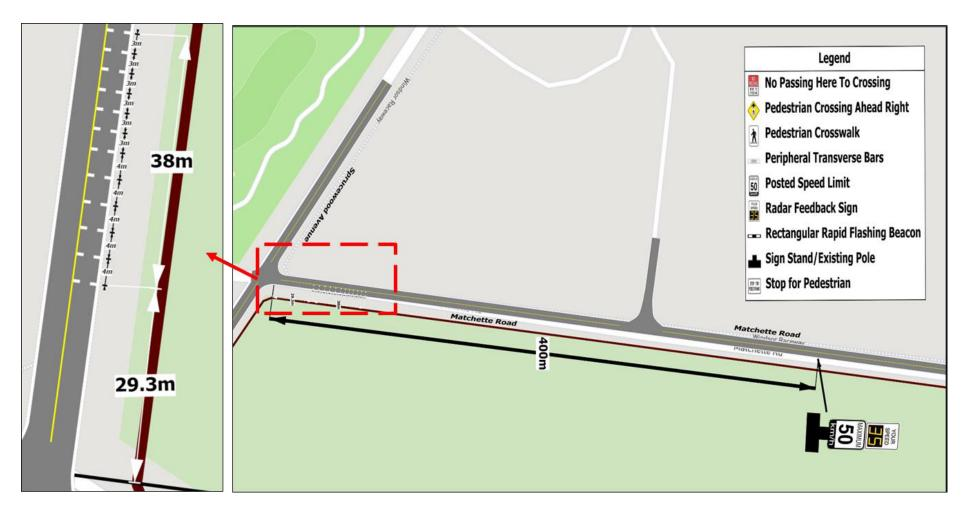


Figure 2. Matchette Road at Sprucewood Avenue

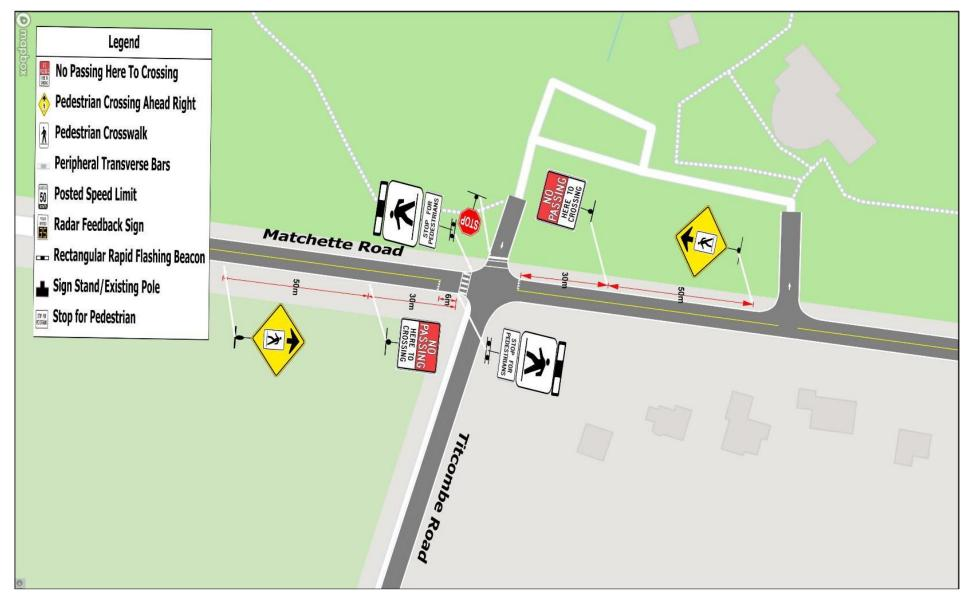


Figure 3. Level 2 Type C Pedestrian Crossover at Titcombe and Matchette Road (Future Development)